California Environmental Protection Agency

AIR RESOURCES BOARD



Compliance Offset Protocol U.S. Forest Projects

Adopted: [Adoption Date]

(This page left intentionally blank)

Table of Contents

Chapter 1. Purpose and Definition	1
1.1. Purpose	1
1.2. Definitions	1
Chapter 2. Eligible Activities – Quantification Methodology	10
2.1. Reforestation	10
2.2. Improved Forest Management	11
2.3. Avoided Conversion	12
Chapter 3. Eligibility	14
3.1. General Eligibility Requirements	14
3.2. Location	23
3.3. Offset Project Operator or Authorized Project Designee	24
3.4. Additionality	24
3.4.1. Legal Requirement Test	25
3.4.2. Performance Standard Evaluation	26
3.5. Permanence	28
3.5.1. Project Life and Minimum Time Commitment	29
3.5.2. Identifying a Reversal	29
3.5.3. Compensating for a Reversal	31
3.6. Offset Project Commencement	32
3.7. Project Crediting Period	33
3.8. Regulatory Compliance	34
Chapter 4. Offset Project Boundary – Quantification Methodology	34
4.1. Reforestation	34
4.2. Improved Forest Management	37
4.3. Avoided Conversion	41
Chapter 5. Quantifying GHG Emission Reductions and GHG Removal Enhar	ncements –
Quantification Methodology	44
5.1. Reforestation Projects	46
5.1.1. Estimating Baseline Onsite Carbon Stocks	46
5.1.2. Estimating Baseline Carbon in Harvested Wood Products	48

5.1.3. Determining Actual Onsite Carbon Stocks	49
5.1.4. Determining Actual Carbon in Harvested Wood Products	49
5.1.5. Calculating Secondary Effects	50
5.2. Improved Forest Management Projects	52
5.2.1. Estimating Baseline Onsite Carbon Stocks – Private Land	53
5.2.2. Estimating Baseline Onsite Carbon Stocks – Public Land	64
5.2.3. Estimating Baseline Carbon in Harvested Wood Products	65
5.2.4. Determining Actual Onsite Carbon Stocks	66
5.2.5. Determining Actual Carbon in Harvested Wood Products	66
5.2.6. Calculating Secondary Effects	67
5.3. Avoided Conversion Projects	67
5.3.1. Estimating Baseline Onsite Carbon Stocks	67
5.3.2. Estimating Baseline Carbon in Harvested Wood Products	71
5.3.3. Determining Actual Onsite Carbon Stocks	72
5.3.4. Determining Actual Carbon in Harvested Wood Products	73
5.3.5. Calculating Secondary Effects	73
Chapter 6. Monitoring – Quantification Methodology	74
Chapter 7. Reporting	75
7.1. Listing Requirements	75
7.1.1. All Forest Offset Projects	76
7.1.2. Reforestation Projects	80
7.1.3. Improved Forest Management Projects on Private Lands	81
7.1.4. Improved Forest Management Projects on Public Lands	82
7.1.5. Avoided Conversion Projects	83
7.2. Offset Project Data Report	84
7.2.1. Annual Reporting	85
7.2.2. Additional Reporting for Verification Years	87
Chapter 8. Verification	88
8.1. Full Verification	89
8.1.1. Sequential Sampling	92
8.1.1.1. Paired Plots	97

8.1.1.2. Unpaired Plots	98
8.2. Less-Intensive Verification	100
8.3. Verification of Multiple Reporting Periods	100
8.4. Verification Team	100
Appendix A. Developing an Inventory of Forest Project Carbon Stocks - Quantificat	tion
Methodology	102
Appendix B. Modeling Carbon Stocks – Quantification Methodology	111
Appendix C. Estimating Carbon in Wood Products – Quantification Methodology	114
Appendix D. Determination of a Forest Project's Reversal Risk Rating	129
Appendix E. Reforestation Project Eligibility	134
Appendix F. Determining a Value for Common Practice – Quantification Methodolog	gy
	136
Appendix G. References	138

Chapter 1. Purpose and Definition

1.1. Purpose

- (a) The purpose of the Compliance Offset Protocol U.S. Forest Projects (protocol) is to quantify greenhouse gas emission reductions and greenhouse gas removal enhancements associated with the sequestration of carbon achieved by increasing and/or conserving forest carbon stocks.
- (b) AB 32 exempts quantification methodologies from the Administrative Procedure Act (APA);¹ however those elements of the protocol are still regulatory. The exemption allows future updates to the quantification methodologies to be made through a public review and Board adoption process but without the need for rulemaking documents. Each protocol identifies sections that are considered quantification methodologies and exempt from APA requirements. Any changes to the non-quantification elements of the offset protocols would be considered a regulatory update subject to the full regulatory development process. Those sections that are considered to be a quantification methodology are clearly indicated in the title of the chapter or subchapter if only a portion of that chapter is considered part of the quantification methodology of the protocol.

1.2. Definitions

- (a) For the purposes of this protocol, the following definitions apply:
 - (1) "Above-Ground Live Biomass" means the total mass of biomass in live trees including the stem, branches, and leaves or needles, brush and other woody live plants above ground.
 - (2) "Accuracy" is defined in section 95102 of the Mandatory Reporting Regulation.
 - (3) "Activity-Based Funding" means the budget line items that are dedicated to agency accomplishments in vegetation management, including precommercial thinning, commercial thinning, harvest, hazard tree removal,

1

¹ Health and Safety Code section 68571

hazardous fuel reductions, and other management activities designed to achieve forest sustainability health objectives.

- (4) "Allometric Equation" means an equation that utilizes the genotypical relationship among tree components to estimate characteristics of one tree component from another. Allometric equations allow the below ground root volume to be estimated using the above-ground bole volume.
- (5) "Assessment Area" means a distinct forest community within geographically identified ecoregions that consists of common regulatory and political boundaries that affect forest management. The size of an assessment area is determined by efforts to achieve optimal statistical confidence across multiple scales using U.S. Forest Service Forest Inventory and Analysis Program (FIA) plots for biomass. Maps of the assessment areas and the associated data may be found on ARB's website.
- (6) "Avoided Conversion Project" means a type of forest project consisting of specific actions that prevent the conversion of privately owned forestland to a non-forest land use by dedicating the land to continuous forest cover through a conservation easement or transfer to public ownership.
- (7) "Basal Area" means the cross-sectional area of a tree at breast height calculated from diameter at breast height.
- (8) "Basal Area Retention" means the average basal area per acre remaining in a harvest unit after a harvest. Basal area within a harvest unit is averaged on a per acre basis including standing live trees equal to or greater than 1 inch in diameter at breast height within the harvest, regardless of species.
- (9) "Best Management Practices" means management practices determined by a state or designated planning agency to be the most effective and practicable means (including technological, economic, and institutional considerations) of controlling point and nonpoint source pollutants at levels compatible with environmental quality goals.
- (10) "Bias" is defined in section 95102 of the Mandatory Reporting Regulation.
- (11) "Biological Emissions" means greenhouse gas emissions that are released directly from forest biomass, both live and dead, including forest soils. For

- forest projects, biological emissions are deemed to occur when the reported tonnage of onsite carbon stocks, relative to baseline levels, declines from one reporting period to the next.
- (12) "Bole" means a trunk or main stem of a tree.
- (13) "Broadcast Fertilization" means a fertilizer application technique where fertilizer is spread across the soil surface.
- (14) "Cap-and-Trade Regulation" or "Regulation" means ARB's regulation establishing the California Cap on Greenhouse Gas Emissions and Market-Based Compliance Mechanisms as set forth in title 17, California Code of Regulations, chapter 1, subchapter 10, article 5 (commencing with section 95800).
- (15) "Carbon Pool" means a greenhouse gas reservoir.
- (16) "Commercially Viable" means profitable, either without subsidies or with reliable, long-term subsidies. The assessment of commercial viability shall be determined by analysis of comparable practices within the assessment area on comparable conditions (slope, soils, access to markets, etc.). For grazing, if the level of grazing activity has been equal to or less than 0.5 Animal Unit Months (AUMs) per acre, the grazing activity is not commercially viable.
- (17) "Common Practice" means, for the purposes of this protocol, the average carbon stocks (metric tons) of the above-ground portion of standing live tree from within the forest project's assessment area, derived from FIA plots on all private lands within the defined assessment area.
- (18) "Confidence Deduction" means a deduction applied to a forest carbon inventory for each reporting period to account for statistical uncertainty associated with sampling in order to ensure that estimates of GHG emission reductions and GHG removal enhancements are conservative.
- (19) "Cropland" means land under cultivation including cropland harvested, crop failures, cultivated summer fallow, idle cropland, and cropland used only for pasture as defined by the United States Department of Agriculture.
- (20) "Even-Aged Management" means management where the trees in individual forest stands have only small differences in their ages (a single

- age class). By convention, the spread of ages does not differ by more than 20 percent of the intended rotation.
- (21) "Forest Management" means the commercial or noncommercial growing and harvesting of forests.
- (22) "Forest Project" means a planned set of activities designed to increase removals of CO₂ from the atmosphere, or reduce or prevent emissions of CO₂ to the atmosphere, through increasing and/or conserving forest carbon stocks.
- (23) "Forestland" means land that supports, or can support, at least 10 percent tree canopy cover and that allows for management of one or more forest resources, including timber, fish and wildlife, biodiversity, water quality, recreation, aesthetics and other public benefits.
- (24) "Harvest Unit" means an area of forest vegetation that has been harvested as a cohesive unit and generally has uniform distribution of retained vegetation, if any..
- (25) "Improved Forest Management Project" or "IFM Project" means a type of forest project involving management activities that increase carbon stocks on forested land relative to baseline levels of carbon stocks.
- (26) "Intentional Back Burn" means a controlled burn set by, or at the request of, a local, state, or federal fire protection agency for the purpose of protecting forestlands from an advancing wildfire that began on another property through no negligence, gross negligence, or willful misconduct of the forest owner.
- (27) "Litter" means any piece(s) of dead woody material from a tree, e.g., dead boles, limbs, and large root masses, on the ground in forest stands that is smaller than material identified as lying dead wood.
- (28) "Logical Management Unit" or "LMU" means all landholdings or any subset of landholdings managed explicitly as a defined planning unit that the forest owner(s) and its affiliate(s) either own in fee or hold timber rights on, in which the landholdings or subunit of landholdings are within the same assessment area(s) where the project is located. An LMU may be characterized by its unique biological, geographical, and/or geological

attributes, delimited by watershed boundaries and/or elevational zones, and/or unique road networks. Where even aged management is utilized, an LMU must have a uniform distribution (by area) of 10-year age classes that extend to the normal rotation age (variation of any 10-year age class not to exceed 20%) or; where uneven aged management is utilized, an LMU must have between 33% and 66% of the forested stands exceeding the retention standards identified in the growth and harvest projections by a minimum of 25% (basal area). In the absence of a management plan that indicates harvest volumes, the standing inventory of the LMU must be within 20% of the landholdings owned by the forest owner(s) and its affiliate(s) within the assessment area. Timber volumes harvested or scheduled to be harvested must be conducted through modeling growth and yield with an approved growth and yield model or conducted through a stand table projection that indicates sustainable harvest levels.

- (29) "Lying Dead Wood" means any piece(s) of dead woody material from a tree, e.g., dead boles, limbs, and large root masses, on the ground in forest stands. Lying dead wood is all dead tree material with a minimum average diameter of 5" and a minimum length of 8'. Anything not meeting the measurement criteria for lying dead wood will be considered litter. Stumps are not considered lying dead wood.
- (30) "Native Forest" means forests occurring naturally in an area, as neither a direct nor indirect consequence of human activity post-dating European settlement.
- (31) "Natural Forest Management" means forest management practices that promote and maintain native forests comprised of multiple ages and mixed native species at multiple landscape scales. The application of this definition, its principles, detailed definition, and implementation are discussed further in the subchapter 3.1.
- (32) "Non-Forest Cover" means land with a tree canopy cover of less than 10 percent.
- (33) "Non-Forest Land Use" means an area managed for uses other than for the production of timber and other forest products or for the maintenance of

- woody vegetation for such indirect benefits as protection of catchment areas, wildlife habitat, or recreation.
- (34) "Non-Harvest Disturbance" means a reduction in forest cover that is not a direct result of harvest, such as wildfire and insect disturbances.
- (35) "Onsite Carbon Stocks" means the quantity of carbon contained in the following carbon pools, if classified as an included carbon pool per the project type-specific offset project boundary: carbon stocks in all portions of standing live and standing dead trees, shrubs and herbaceous understory, and soil.
- (36) "Open Canopy Harvest Unit" means a harvest unit with an area of 3 acres of greater that has less than 50 square feet of basal area retention.
- (37) "Primary Effect" means the forest project's intended changes in carbon stocks, greenhouse gas emissions, or greenhouse gas removals.
- (38) "Professional Forester" means a professional engaged in the science and profession of forestry. For forest projects that occur in a jurisdiction that has professional forester licensing laws and regulations, a professional forester must be credentialed in that jurisdiction. Where a jurisdiction does not have a professional forester law or regulation, then a professional forester is defined as either having the Certified Forester credentials managed by the Society of American Foresters, or other valid professional forester license or credential approved by a government agency in a different jurisdiction. For forest projects that occur on lands held in trust by the United States for a tribe or a tribal member, or on tribally owned fee land, a Professional Forester with credentials managed by the Society of American Foresters, Tribal Forest Manager, Tribal Timber Sale Officer, Tribal or BIA Officer in Charge, or BIA Regional Forester is sufficient.
- (39) "Project Area" means the area inscribed by the geographic boundaries of a forest project, as defined following the requirements in chapter 2 of this protocol. Also, the property associated with this area.
- (40) "Project Life" means the period of time between offset project commencement and a period of 100 years following the issuance of any

- ARB or registry offset credit for GHG emission reductions or GHG removal enhancements achieved by the offset project.
- (41) "Public Lands" means lands that are owned by a public governmental body such as a municipality, county, state, or country.
- (42) "Qualified Conservation Easement" means a conservation easement that explicitly refers to the requirements of the regulation and this protocol and apply to current and all subsequent forest owners for the full duration of the forest project's life. To be "qualified" for purposes of ARB's compliance offset program, the conservation easement must be granted by the owner in fee to a qualified holder of a conservation easement in accordance with the conservation easement enabling statute of the state in which the project is located; be perpetual in duration; and expressly acknowledge that ARB is a third party beneficiary of the conservation easement with the right to enforce all obligations under the easement and all other rights and remedies, including standing as an interested party in any proceeding affecting the easement, conveyed to the holder of the easement.
- (43) "Reforestation Project" means a type of forest project involving the restoration of tree cover on land that currently has no, or minimal, tree cover.
- (44) "Secondary Effects" means unintended changes in carbon stocks, greenhouse gas emissions, or greenhouse gas removals caused by the forest project.
- (45) "Significant Disturbance" means any natural impact that results in a loss of at least 20 percent of the above-ground standing live tree biomass that is not the result of intentional or grossly negligent acts of the forest owner.
- (46) "Sound Cubic-Foot Volume" or "VOLCFSND," in reference to trees where the diameter is measured at breast height (DBH), means the volume of sound wood in the central stem of a sample tree ≥5.0 inches in diameter from a 1-foot stump to a minimum 4-inch top diameter or to where the central stem breaks into limbs all of which are <4.0 inches in diameter. For woodland species VOLCFSND is the net volume of wood and bark from the DRC measurement point(s) to a minimum 1½ -inch top diameter; includes

- branches that are at least 1½ inches in diameter along the length of the branch. This is a per tree value and must be multiplied by trees per acre of unadjusted growth trees to obtain per acre information. This is not used for trees with <5.0 inches. Does not include rotten and missing cull (volume loss due to rotten and missing cull defect has been deducted).
- (47) "Species Diversity Index" means the maximum amount of any one native species allowed with n a project, by percentage.
- (48) "Stand" means an individual unit or polygon that is relatively homogeneous in terms of the carbon stocking within its borders. For live and dead trees, the determination of stand boundaries is usually based on forest vegetation attributes, such as species, size (age), and density characteristics. For soils, the determination of soil stand boundaries is made on similar soil types.
- (49) "Standing Dead Tree Carbon Stocks" means the carbon in standing dead trees. Standing dead trees include the stem, branches, roots, or section thereof, regardless of species, with a minimum diameter at breast height of five inches and a minimum height of 15 feet. Stumps are not considered standing dead stocks.
- (50) "Standing Live Tree Carbon Stocks" means the carbon in standing live trees. Live trees include the stem, branches, and roots, regardless of species, with a minimum diameter at breast height of five inches and a minimum height of 15 feet.
- (51) "Stocks" or "Carbon Stocks" means the quantity of carbon contained in an identified greenhouse gas reservoir (or carbon pool).
- (52) "Strata," plural of stratum (see below), means the set of different groupings for a specific attribute, such as vegetation or soil.
- (53) "Stratum" means a group of stands that contain a similar attribute, such as vegetation or soils attributes.
- (54) "Tree" means a woody perennial plant, typically large and with a welldefined stem or stems carrying a more or less definite crown with the capacity to attain a minimum diameter at breast height of 5 inches and a

- minimum height of 15 feet with no branches within 3 feet from the ground at maturity.
- (55) "Uneven-Aged Management" means management that leads to forest stand conditions where the trees differ markedly in their ages, with trees of three or more distinct age classes either mixed or in small groups.
- (b) For terms not defined in subchapter 1.2(a), the definitions in section 95802 of the Cap-and-Trade Regulation (Regulation) apply.
- (c) For purposes of this protocol, the following acronyms apply:
 - (1) "AB 32" means Assembly Bill 32, the Global Warming Solutions Act of 2006.
 - (2) "ACD" means avoided conversion project discount factor.
 - (3) "APA" means the Administrative Procedure Act.
 - (4) "ARB" means the California Air Resources Board.
 - (5) "BIA" means the Bureau of Indian Affairs.
 - (6) "C" means carbon.
 - (7) "CH₄" means methane.
 - (8) "CO₂" means carbon dioxide.
 - (9) "CO₂e" means carbon dioxide equivalent.
 - (10) "CP" means common practice.
 - (11) "CRM" means component ratio method.
 - (12) "DBH" means diameter at breast height.
 - (13) "FIA" means USDA Forest Service Forest Inventory and Analysis program.
 - (14) "HSR" means high stocking reference.
 - (15) "GHG" means greenhouse gas.
 - (16) "GIS" means geographic information systems.
 - (17) "HCP" means habitat conservation plan.
 - (18) "ICS" means initial above-ground standing live tree carbon stocks per acre.
 - (19) "IFM" means improved forest management.
 - (20) "lb" means pound.
 - (21) "LMU" means logical management unit.
 - (22) "MBL" means minimum baseline level for above-ground standing live tree carbon stocks.
 - (23) "MT" means metric ton.

- (24) "N₂O" means nitrous oxide.
- (25) "OPDR" means Offset Project Data Report.
- (26) "SHA" means safe harbor agreement.
- (27) "SSR" means GHG sources, sinks, and reservoirs.
- (28) "THP" means timber harvesting plan.
- (29) "QA/QC" means quality assurance and quality control.
- (30) "USFS" means United States Forest Service.
- (31) "VOLCFSND" means sound cubic-foot volume.
- (32) "WCS" means weighted average carbon stocks.

Chapter 2. Eligible Activities – Quantification Methodology

This protocol includes three forest management activities designed to increase removals of CO₂ from the atmosphere or reduce or prevent emissions of CO₂ to the atmosphere through increasing and/or conserving forest carbon stocks. The following types of forest management activities are eligible:

2.1. Reforestation

This protocol applies to forest offset projects that restore tree cover on land that is not at optimal stocking levels and has minimal short-term (30-years) commercial opportunities.

- (a) To be eligible under this protocol, a reforestation project must involve tree planting or removal of impediments to natural reforestation, on land that:
 - (1) Has had less than 10 percent tree canopy cover for a minimum of 10 years; or
 - (2) Has been subject to a significant disturbance that resulted in a loss of at least 20 percent of the land's above-ground standing live tree biomass.
- (b) To be eligible under this protocol, a reforestation project must not:
 - (1) Involve rotational harvesting of reforested trees or any harvesting of preexisting carbon in live trees during the first 30 years after offset project commencement unless such harvesting is needed to prevent or reduce an imminent threat of disease. Such harvesting may only occur if the Offset Project Operator or Authorized Project Designee provides a written

- statement from the government agency in charge of forestry regulation in the state where the project is located stipulating that the harvesting is necessary to prevent or mitigate disease; and
- (2) Undertake tree planting or removal of impediments to natural reforestation if a commercial harvest of healthy live trees has occurred within 10 years or since the occurrence of a significant disturbance, whichever period is shorter.
- (c) The project area for a reforestation project:
 - (1) May be situated on either private or public lands, excluding federal lands that are not included in the categories of land listed in subchapter 3.2(f) of this protocol;
 - (2) May have boundaries that are not finalized until the second full verification. The boundary that is set at the second site visit verification shall be the Project Area boundary for the duration of the project, provided that:
 - (A) All lands included in the project area were initially included in the project area during listing; and
 - (B) The project has elected to defer its initial inventory until the second full verification;
 - (3) Can be contiguous or separated into tracts;
 - (4) May extend across multiple assessment areas within an ecosection or supersection but may not extend across more than two adjacent ecosections or supersections as identified in the supersection maps available from the Forest Offset Protocol Resources section of ARB's website; and
 - (5) May not include land that is subject to a conservation easement with federal holders.

2.2. Improved Forest Management

This protocol applies to forest offset projects that involve management activities that maintain or increase carbon stocks on forested land relative to baseline levels of carbon stocks as defined in subchapter 5.2 of this protocol.

(a) Eligible management activities may include, but are not limited to:

- (1) Increasing the overall age of the forest by increasing rotation ages;
- (2) Increasing the forest productivity by thinning diseased and suppressed trees;
- (3) Managing competing brush and short-lived forest species;
- (4) Increasing the stocking of trees on understocked areas; and/or
- (5) Maintaining stocks at a high level.
- (b) The project area for an improved forest management project:
 - (1) Must be finalized by the conclusion of the initial verification;
 - (2) May be situated on either private or public lands, excluding federal lands that are not included in the categories of land listed in subchapter 3.2(f) of this protocol;
 - (3) Must be situated on land that has greater than 10 percent tree canopy cover;
 - (4) May define geographic boundaries such that non-forested areas or areas not under forest management are excluded from the project area;
 - (5) Can be contiguous or separated into tracts;
 - (6) May extend across multiple assessment areas within an ecosection or supersection but may not extend across more than two adjacent ecosections or supersections as identified in the supersection maps available from the Forest Offset Protocol Resources section of ARB's website; and
 - (7) May not include land that is subject to a conservation easement with federal holders.

2.3. Avoided Conversion

This protocol applies to forest offset projects that involve preventing the conversion of forestland to a non-forest land use by dedicating the land to continuous forest cover through a qualified conservation easement or transfer to public ownership, excluding transfer to federal ownership.

- (a) To be eligible under this protocol, an avoided conversion project must:
 - (1) Take place on lands that are privately owned prior to offset project commencement; and

(2) Demonstrate that there is a significant threat of conversion of project land to a non-forest land use by following the requirements for establishing the project's baseline in subchapter 5.3 of this protocol.

(b) The project area:

- (1) Must be finalized by the conclusion of the initial verification;
- (2) Must be situated on private land, unless the land is transferred to public ownership as part of the project;
- (3) Must be entirely covered by a qualified conservation easement or entirely transferred to public ownership;
- (4) Must be defined through the required appraisal process;
- (5) Must be determined according to the following boundary definitions based on the type of anticipated conversion:
 - (A) Residential The boundary of the parcel or parcels that have been appraised as having a "higher and better use" in residential development;
 - (B) Agricultural production or mining The boundary of the parcel or parcels that have been appraised as having a "higher and better use" in agricultural production or mining;
 - (C) Recreation The boundary of the parcel or parcels that have been appraised as having a "higher and better use" as recreation, including forested areas within 200 feet of fairways, greens, and buildings where conversion to a golf course is anticipated; and
 - (D) Commercial or industrial buildings The boundary of the parcel or parcels that have been appraised as having a "higher and better use" as commercial or industrial buildings, including forested areas within 200 feet of suitable building sites;
- (6) Can be contiguous or separated into tracts;
- (7) May extend across multiple assessment areas within an ecosection or supersection but may not extend across more than two adjacent ecosections or supersections as identified in the supersection maps available from the Forest Offset Protocol Resources section of ARB's website; and

(8) May not include land that is subject to a conservation easement with federal holders.

Chapter 3. Eligibility

In addition to the offset project eligibility criteria and regulatory program requirements set forth in subarticle 13 of the Regulation, forest offset projects must adhere to the eligibility requirements below.

3.1. General Eligibility Requirements

- (a) In order to be eligible under this protocol, a forest offset project must:
 - (1) Meet the natural forest management criteria set forth in table 3.1;

Table 3.1. Natural Forest Management Criteria for Forest Offset Projects

Natural Forest Management Criteria	Assessment	Timeline for Meeting Criteria			
Native Species					
Project consists of at least 95% native species based on the sum of carbon in the standing live tree carbon pool. The assessment must be conducted using estimates of stems per acre. Native species are identified under the heading "Associated"	Assessed at initial and all subsequent verifications from inventory data	Project must demonstrate continuous progress towards meeting requirement and must meet criterion within 25 reporting periods.			
Species" in the Assessment Area Data File associated with this protocol version available on the Forest Offset Protocol Resources section of ARB's website.	uata	Project is not eligible unless it is demonstrated that management activities will enable this goal to be			
If a state/regional reference is unavailable or inadequate, documentation from a state botanist or other qualified independent resource, recognized as expert by academic,		achieved within 25 reporting periods.			
private and government organizations, must be submitted indicating that the project promotes and maintains native forests.		Projects must continue to meet requirement for the duration of the project life.			
Composition of Nativ	e Species				
Reforestation Projects To the extent seed is available, and/or physical site characteristics permit, reforestation projects that involve planting of seedlings must plant a mixture of species such that no single species' prevalence, measured as the percent of all live tree stems in the project area, exceeds the percentage value shown under the heading 'Species Diversity Index' in the Assessment Area Data File associated with this protocol version available on the Forest Offset Protocol Resources section of ARB's website. Where seed is unavailable, the reforestation project is based on natural regeneration, or physical site	Assessed at initial and all subsequent verifications from inventory data.	Project must demonstrate continuous progress towards meeting requirement and must meet criterion within 25 reporting periods. Project is not eligible unless it is demonstrated that management activities will enable this goal to be achieved within 25 reporting periods.			
characteristics are limiting, a written statement from the government agency in charge of forestry regulation in the		Projects must continue to meet requirement for the			

state where the project is located stipulating that seed is unavailable, the reforestation project is based on natural regeneration, or physical site characteristics are limiting must be submitted.

Improved Forest Management and Avoided Conversion Projects

Where the project area naturally consists of a mixed species distribution, no single species' prevalence, measured as the percent of the basal area of all live trees in the project area, exceeds the percentage value of standing live tree carbon shown under the heading "Species Diversity Index" in the Assessment Area Data File associated with this protocol version available on the Forest Offset Protocol Resources section of ARB's website.

Where the project area does not naturally consist of a mixed species distribution, a written statement from the government agency in charge of forestry regulation in the state where the project is located stipulating that the project area does not naturally consist of a mixed species distribution must be submitted

All Project Types

Where supported by scientific peer-reviewed research, the planting of native species outside of their current distribution is allowed as an adaptation strategy due to climate change. Such planting must be done in accordance with a state or federally approved adaptation plan, or a local plan that has gone through a transparent public review process. A written statement must be submitted from the government agency in charge of forestry regulation in the state where the project is located stipulating that the planting of native trees outside their current range is appropriate as an adaptation to climate change.

duration of the project life.

Distribution of Age Classes/Sustainable Management

All forest landholdings within geographic areas eligible under this protocol (the contiguous United States and eligible portions of Alaska identified on the map available from the Forest Offset Protocol Resources section of ARB's website), including the project area, owned or controlled by the forest owner(s) and its affiliates (as defined in subchapter 3.1(a)(2)) are currently under one or a combination of the following:

- 1. Third party certification under the Forest Stewardship Council, Sustainable Forestry Initiative, or Tree Farm System, whose certification standards require adherence to and verification of harvest levels which can be permanently sustained over time, or
- 2. Operating under a renewable long-term management plan that demonstrates harvest levels which can be permanently sustained over time and that is sanctioned and monitored by a state or federal agency, or

Criterion applies at first commercial harvest and is assessed during each subsequent verification Project must meet requirement at all times during the project life upon initiating first regeneration or commercial harvest.

3. The forest owner(s) must employ uneven-aged silvicultural practices and canopy retention averaging at least 40 percent across the forest, as measured on all contiguous 20 acre areas within the entire forestland owned by the forest owner(s), including land within and outside of the project area. (Areas impacted by Significant Disturbance may be excluded from this test.) If even-aged management is practiced, on a watershed scale up to 10,000 acres (or the project area, whichever is smaller), projects must maintain no more than 40 percent of their forested acres in ages less than 20 years. (Areas impacted by Significant Disturbance may be excluded from this test.)	Assessed at initial and all subsequent site visit verifications	Project must demonstrate continuous progress towards meeting requirement and must meet criterion within 25 reporting periods. Project is not eligible unless it is demonstrated that management activities will enable this goal to be achieved within 25 reporting periods. Projects must continue to meet requirement for the duration of the project life.
Structural Elements (Standing a	nd Lying Dead V	
For portions of the project area that have not recently undergone salvage harvesting: If a verifier determines that the quantity of lying dead wood is commensurate with recruitment from standing dead trees (i.e., there is no evidence that lying dead wood has been actively removed), the project must maintain (or demonstrate ongoing progress toward) an average of at least: • one (1) metric ton of carbon (C) per acre; or • 1% of standing live tree carbon stocks, in standing dead wood, whichever is higher. If a verifier determines that the quantity of lying dead wood is not commensurate with recruitment from standing dead trees (i.e., it appears lying dead wood has been actively removed), the project must maintain (or demonstrate ongoing progress toward) an average of at least: • two (2) metric tons of carbon (C) per acre; or • 1% of standing live tree carbon stocks, in standing dead wood, whichever is higher. Standing dead wood may be evenly or unevenly distributed throughout the portion of the project area unaffected by salvage harvesting, as long as the appropriate minimum average tonnage per acre requirement is met.	Assessed during initial and all subsequent verifications from inventory data Reforestation projects as qualified in subchapter 5.1.1(b)(2) may defer assessment until the submission of the Offset Project Data Report that will undergo the second site-visit verification.	Portions of the project area that have not recently undergone salvage harvesting must demonstrate continuous progress towards meeting requirement and must meet criterion within 25 reporting periods. Project is not eligible unless it is demonstrated that management activities will enable this goal to be achieved within 25 reporting periods. Projects must continue to meet requirement for the duration of the project life.
For portions of the project area that have undergone salvage harvesting within the previous reporting period: If a verifier determines that the quantity of lying dead wood following salvage harvest is commensurate with recruitment		Portions of the project area that have undergone salvage harvesting within the previous reporting

from standing dead trees, the project must maintain (or demonstrate ongoing progress toward) an average of at least two (2) metric tons of carbon (C) per acre in *standing* dead wood.

If a verifier determines that the quantity of lying dead wood following harvest is **not** commensurate with recruitment from standing dead trees, the project must maintain (or demonstrate ongoing progress toward) an average of at least four (4) metric tons of carbon (C) per acre in *standing* dead wood.

Standing dead wood may be evenly or unevenly distributed throughout the portion of the project area subject to salvage harvesting, as long as the appropriate minimum average tonnage per acre requirement is met.

period must continue to meet those requirements for a period of 30 reporting periods following the salvage harvest. After 30 reporting periods, the portion of the project area subject to salvage harvesting must meet the requirements for portions that have not recently undergone salvage harvesting.

Projects must continue to meet requirement for the duration of the project life.

- (2) When a harvest plan is submitted to a state or federal agency or when commercial harvesting is initiated, the Offset Project Operator or Authorized Project Designee must demonstrate that sustainable harvesting practices are employed on all forest landholdings within the geographic areas eligible under this protocol (the contiguous United States and eligible portions of Alaska identified on the map available from the Forest Offset Protocol Resources section of ARB's website), including the project area, that are owned or controlled by the forest owner(s) and its affiliates;
 - (A) For the purposes of the sustainable harvesting practices requirements, an affiliate means any person or entity that, directly or indirectly through one or more intermediaries, controls, is controlled by, or is under common control by the forest owner(s) where the forest owner(s) has greater than 50 percent interest, including any general or limited partnership in which the forest owner(s) is a partner and any limited liability company in which the forest owner(s) holds more than 50 percent of the voting ownership. For the purposes of this definition, "control" means the possession, direct or indirect, of the power to direct or cause the direction of the management and policies of a person, whether through the ownership of voting securities, by contract or otherwise. For the purposes of this definition, "person" means an individual or a general partnership, limited partnership, corporation, professional corporation, limited liability company, limited liability

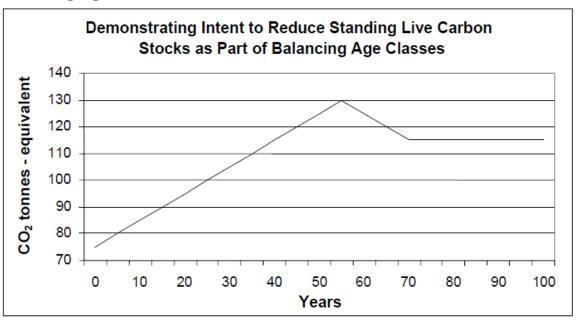
- partnership, joint venture, trust, business trust, cooperative or association or any other legally-recognized entity;
- (B) If a forest owner or affiliate acquires new forest landholdings during the project life, the land must be incorporated under the certification or management plan within 5 years of acquisition;
- (C) Sustainable long-term harvesting practices must be demonstrated through one or a combination of the following options:
 - The forest owner(s) must be certified under the Forest
 Stewardship Council, Sustainable Forestry Initiative, or Tree Farm
 System certification programs. The terms of certification must
 require adherence to and verification of harvest levels which can
 be permanently sustained over time;
 - The forest owner(s) must adhere to a renewable long-term management plan that demonstrates harvest levels which can be permanently sustained over time and that is sanctioned and monitored by a state or federal agency; or
 - 3. The forest owner(s) must employ uneven-aged silvicultural practices (if harvesting occurs) on all of the forest owner's landholdings within the assessment area containing the project and maintain canopy cover averaging at least 40 percent across all of the forest owner's landholdings within the assessment area containing the project as measured on contiguous 20 acre areas within the forest owner's landholdings found in any of these assessment areas, including land within and outside of the project area (areas impacted by significant disturbance may be excluded from this test);
- (3) Maintain or increase standing live tree carbon stocks within the project area over any 10 consecutive year period during the project life except as allowed for in subchapter 3.1(b)(1);
- (4) If harvesting occurs within the project area, meet the following harvest unit size and buffer area requirements:

- (A) Harvest units that have less than 50 square feet of basal area retention must not exceed 40 acres in total area;
- (B) Open canopy harvest units, harvest units with an area of 3 acres or greater that have less than 50 square feet of basal area retention, must have a buffer area of forest vegetation containing at least 50 square feet of basal area retention must surround the harvest unit. The width of the buffer area must be a minimum of the area of the harvest unit, rounded up to the nearest acre, multiplied by 40; and
- (C) Cuts on harvest units that occurred prior to the project commencement date are exempt from subchapters 3.1(a)(4)(A) and 3.1(a)(4)(B) provided that no new harvests occur in the previously cut harvest unit or would-be buffer area until the harvest unit cut prior to project commencement meets the requirements of subchapter 3.1(a)(4)(A) and 3.1(a)(4)(B); and
- (5) If project lands were included in a carbon offset project in a voluntary offset program other than one of the approved early action offset quantification methodologies:
 - (A) Demonstrate that it has met all legal and contractual requirements to allow it to terminate its project relationship with the voluntary offset program and be listed using this compliance offset protocol;
 - (B) Demonstrate that all credits issued or to be issued under the voluntary offset program have been actualized prior to the compliance project start date; and
 - (C) Determine a baseline per the requirements of chapter 5 that incorporates the management practices and resulting forest conditions of the offset project in the voluntary.

- (b) To be eligible under this protocol, a forest offset project must not:
 - (1) Experience a decrease in the standing live tree carbon stocks over any 10 consecutive year period except if the decrease in standing live tree carbon stocks is due to one of the following causes²:
 - (A) The decrease is demonstrably necessary to substantially improve the project area's resistance to wildfire, insect, and/or disease risks where:
 - The actions that will be taken to reduce the risks are documented;
 and
 - 2. The techniques used to improve resistance are supported by relevant published peer reviewed research;
 - (B) The decrease is associated with a planned balancing of age classes (regeneration, sub-merchantable, and merchantable) and is detailed in a long-term management plan that demonstrates harvest levels can be permanently sustained over time and that is sanctioned and monitored by a state or federal agency where:
 - Documentation is submitted at the time of the forest project's listing, indicating that a balancing of age classes, resulting in a decrease in the standing live tree carbon stocks, is planned at the initiation of the forest project (figure 3.1);
 - 2. At no time over the project life does the forest project's inventory of standing live tree carbon stocks fall below the forest project's baseline standing live tree carbon stocks, or 20 percent less than the forest project's standing live tree carbon stocks at the project's initiation, whichever is higher; and
 - Over any 10 consecutive year period, average standing live tree carbon stocks are maintained at or above the standing live tree carbon stocks at the initiation of the project;

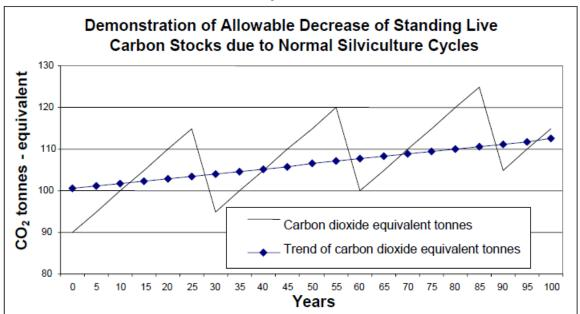
² These exceptions in no way change or affect the requirements related to compensating for reversals as detailed in subchapter 3.5.3.

Figure 3.1. Example of Reducing Standing Live Tree Carbon Stocks as Part of Balancing Age Classes



- (C) The decrease is part of normal silviculture cycles for forest ownerships less than 1,000 acres where periodic harvests remove more biomass than the biomass growth over the past several years where:
 - At no time during the project life does the forest project's inventory of standing live tree carbon stocks fall below the forest project's baseline standing live tree carbon stocks, or 20 percent less than the forest project's standing live tree carbon stocks at the project's initiation, whichever is higher;
 - Over any 10 consecutive year period, average standing live tree carbon stocks is maintained at or above the standing live tree carbon stocks at the initiation of the project; and
 - 3. Documentation submitted at the time the forest project is listed indicates that fluctuations in the forest project's standing live tree carbon stocks are an anticipated silvicultural activity and that the overall trend will be for standing live tree carbon stocks to increase or stay the same over the life of the offset project (figure 3.2);

Figure 3.2. Example of Allowable Decrease of Standing Live Tree Carbon Stocks due to Normal Silviculture Cycles



- (D) The decrease is due to an unintentional reversal; and
- (E) The decrease in standing live tree carbon stocks occurs after the final crediting period (during the required 100 year monitoring period) and the residual live carbon stocks are maintained at a level that assures all credited standing live tree carbon stocks are permanently maintained;
- (2) Experience a decrease in standing live tree carbon stocks that results in the standing live tree carbon stocks falling below the forest project's baseline standing live tree carbon stocks or 20 percent less than the forest project's standing live tree carbon stocks at the project's initiation, whichever is higher;
- (3) Employ broadcast fertilization; and
- (4) Take place on land that was part of a previously listed compliance offset forest project, unless the previous forest project was terminated due to an unintentional reversal or is an early action offset project transitioning to this protocol according to the provisions of the Regulation and this protocol.

- (c) Offset Project Operators or Authorized Project Designees that use this protocol must:
 - (1) Provide the listing information required by section 95975 of the Regulation and subchapter 7.1 of this protocol;
 - (2) Monitor GHG emission sources, sinks, and reservoirs within the offset project boundary as delineated in chapter 4 per the requirements of chapter6:
 - (3) Quantify GHG emission reductions and GHG removal enhancements per chapter 5;
 - (4) Prepare and submit OPDRs for each reporting period that include the information requirements in subchapter 7.2 of this protocol; and
 - (5) Obtain offset verification services from an ARB-accredited offset verification body in accordance with section 95977 of the Regulation and chapter 8 of this protocol.

3.2. Location

- (a) Only projects located in the United States are eligible under this protocol.
- (b) Forest projects in Alaska are restricted to geographic areas identified on the map available from the Forest Offset Protocol Resources section of ARB's website.
- (c) Forest projects in Hawaii are not eligible at this time due to lack of region-specific data.
- (d) All forest projects on public lands must be approved by the government agency or agencies responsible for management activities on the land. This approval must include an explicit approval of the forest project's baseline, as determined in chapter 5 and must involve any public vetting processes necessary to evaluate management and policy decisions concerning the project activity.
- (e) Forest projects on federal lands that are not included in the categories of land listed in subchapter 3.2(f) are not eligible at this time.
- (f) Forest projects situated on the following categories of land are only eligible under this protocol if they meet the requirements of this protocol and the Regulation, including the waiver of sovereign immunity requirements of section 95975(I) of the Regulation:

- (1) Land that is owned by, or subject to an ownership or possessory interest of a Tribe;
- (2) Land that is "Indian lands" of a Tribe, as defined by 25 U.S.C. §81(a)(1); or
- (3) Land that is owned by any person, entity, or Tribe, within the external borders of such Indian lands.

3.3. Offset Project Operator or Authorized Project Designee

- (a) The Offset Project Operator or Authorized Project Designee is responsible for project listing, monitoring, reporting, and verification.
- (b) The Offset Project Operator or Authorized Project Designee must submit the information required by subarticle 13 of the Regulation and by chapter 7.
- (c) The Offset Project Operator must have the legal authority to implement the offset project.
- (d) The Offset Project Operator may identify an Authorized Project Designee pursuant to section 95974 of the Regulation, to assist or consult with implementation of the forest project.
- (e) A single forest owner must be identified as the Offset Project Operator. If there are multiple forest owners, all forest owners are ultimately responsible for all forest project commitments.
- (f) All information submitted to ARB or an Offset Project Registry must reference the Offset Project Operator and all forest owner(s) who are ultimately responsible for the accuracy and completeness of the information submitted.

3.4. Additionality

Offset projects must meet the additionality requirements of section 95973(a)(2) of the Regulation, in addition to the requirements in this protocol. Eligible offsets must be generated by projects that yield additional GHG emission reductions or removal enhancements that exceed any GHG emission reductions or removal enhancements otherwise required by law or regulation or any GHG emission reductions or removal enhancements that would otherwise occur in a conservative business-as-usual scenario. These requirements are assessed through the Legal Requirement Test in

subchapter 3.4.1 and the Performance Standard Evaluation in subchapter 3.4.2 of this protocol.

3.4.1. Legal Requirement Test

- (a) Emission reductions or removals enhancements achieved by a forest project must exceed those required by any law, regulation, or other legally binding mandate as required in sections 95973(a)(2)(A) and 95975(k) of the Regulation.
- (b) Legally binding mandates may include, but are not limited to:
 - Management plans such as Timber Harvest Plans that are required for government agency approval of harvest activities; and
 - (2) Conservation easements or deed restrictions, except where such conservation easements have been enacted within one year of offset project commencement in support of the forest project.
- (c) The legal requirement test is satisfied if:
 - (1) Project activities are not legally required (as defined in subchapter 3.4) at the time of offset project commencement; and
 - (2) Modeling of the forest project's baseline carbon stocks reflects all legal constraints (as required in subchapter 5 and appendix B).
 - (3) Avoided conversion projects must submit official documentation demonstrating that the type of anticipated land use conversion is legally permissible. Such documentation must fall into at least one of the following categories:
 - (A) Documentation indicating that the current land use policies, including zoning and general plan ordinances, and other local and state statutes and regulations, permit the anticipated type of conversion;
 - (B) Documentation indicating that the forest owner(s) obtained all necessary approvals from the governing county to convert the project area to the proposed type of non-forest land use (including, for instance, certificates of compliance, subdivision approvals, timber conversion permits, other rezoning, major or minor use permits, etc.); or

(C) Documentation indicating that similarly situated forestlands within the project's assessment area were recently able to obtain all necessary approvals from the governing county, state, or other governing agency to convert to a non-forest land use (including, for instance, certificates of compliance, subdivision approvals, timber conversion permits, other rezoning, major or minor use permits, etc.).

3.4.2. Performance Standard Evaluation

- (a) Emission reductions or removals enhancements achieved by a forest project must exceed those likely to occur in a conservative business-as-usual scenario.
- (b) The performance standard evaluation is satisfied if the following requirements are met, on the basis of project type:
 - (1) Reforestation projects
 - (A) A reforestation project that occurs on land that has had less than 10 percent tree canopy cover for at least 10 years automatically satisfies the performance standard evaluation.
 - (B) A reforestation project that occurs on land that has undergone a significant disturbance satisfies the performance standard evaluation if:
 - The forest project corresponds to a scenario in appendix E, table E.1, indicating that it is "eligible" (as determined by the requirements and methods in appendix E); or
 - The forest project occurs on a type of land for which the forest owner(s) has not historically engaged in or allowed timber harvesting.
 - (2) Improved forest management projects
 - (A) An improved forest management project automatically satisfies the performance standard evaluation.
 - (B) Improved forest management project activities are considered additional to the extent they produce GHG emission reductions and GHG removal enhancements in excess of those that would have occurred under a conservative business-as-usual scenario, as defined by the baseline estimation requirements in subchapter 5.2.

- (3) Avoided conversion projects
 - (A) An avoided conversion project satisfies the performance evaluation standard if a real estate appraisal for the project area is submitted indicating that the project area is suitable for conversion and that the alternative land use for the project area has a higher market value than forestland. The appraisal must:
 - Clearly identify the highest value alternative land use for the project area;
 - 2. Indicate how the physical characteristics of the project area are suitable for the alternative land use;
 - a. Where conversion to commercial, industrial, residential, or agricultural land uses is anticipated, the appraisal must indicate that the average slope across the entire project area does not exceed 40 percent;
 - Where conversion to agricultural land use is anticipated, the appraisal must provide evidence of soil suitability for the type of expected agricultural land use and evidence of water availability for the type of expected agricultural land use;
 - Where conversion to mining land use is anticipated, the appraisal must provide evidence of the extent and amount of mineral resources existing in the project area, and the commercial viability of mineral extraction;
 - 3. Identify specific portions of the project area suitable for the identified alternative land use;
 - 4. Where conversion to residential, commercial, industrial or recreational land uses is anticipated, the appraisal must also describe:
 - a. The proximity of the project area to metropolitan areas;
 - b. The proximity of the project area to grocery and fuel services; and accessibility of those services; and
 - c. The population growth within 180 miles of the project area;

- Include any and all costs and revenues associated with the conversion that are necessary to get the property to the higher and better use condition; these costs and revenues would therefore already be included in the appraisal value of the alternative land use;
- 6. Demonstrate that the fair market value of the anticipated alternative land use for the project area is at least 40 percent greater than the value of the current forested land use; and
- 7. Projects with multiple parcels within a project area must meet the requirement that the alternative land use each parcel has at least a 40 percent greater value than the current forested land use. Individual parcels cannot be averaged for eligibility purposes. The Offset Project Operator or Authorized Project Designee must sum the individual appraised values for each parcel within the project area when calculating the ACD.
- (B) The appraisal must be conducted in accordance with the Uniform Standards of Professional Appraisal Practice³ and the appraiser must meet the qualification standards outlined in Internal Revenue Code, Section 170 (f)(11)(E)(ii).⁴

3.5. Permanence

- (a) The Regulation requires that credited GHG emission reductions and GHG removal enhancements be "permanent." For purposes of this protocol 100 years is considered permanent.
- (b) Permanence of forest project GHG emission reductions and removal enhancements is addressed through three mechanisms:

³ Uniform Standards of Professional Appraisal Practice. http://www.uspap.org/#/1/.

⁴ Section 170 (f)(11)(E)(ii) of the Internal Revenue Code defines a qualified appraiser as "an individual who -

⁽I) has earned an appraisal designation from a recognized professional appraiser organization or has otherwise met minimum education and experience requirements set forth in regulations prescribed by the Secretary,

⁽II) regularly performs appraisals for which the individual receives compensation, and

⁽III) meets such other requirements as may be prescribed by the Secretary in regulations or other guidance."

- (1) The requirement for all offset projects to monitor onsite carbon stocks, submit annual Offset Project Data Reports, and undergo third-party verification of those reports with site visits at least every six years for the duration of the project life;
- (2) The regulatory obligation for all intentional reversals of GHG emission reductions and GHG removal enhancements to be compensated for through retirement of other compliance instruments; and
- (3) The maintenance of a forest buffer account by ARB to provide insurance against reversals of GHG emission reductions and GHG removal enhancements due to unintentional causes.

3.5.1. Project Life and Minimum Time Commitment

- (a) Forest projects must continue to monitor, report, and verify offset project data for the duration of the project life.
- (b) There are three possible exceptions to this minimum time commitment:
 - (1) A forest project automatically terminates if an unintentional reversal occurs that reduces the forest project's standing live tree carbon stocks below the forest project's baseline standing live tree carbon stocks. If this occurs, the requirements of section 95983 of the Regulation apply;
 - (2) A forest project automatically terminates if project lands or timber rights are sold to an entity that does not elect to take over the forest project responsibilities and commitments. Such a termination will require a quantity of ARB offset credits to be retired, as specified in subchapter 3.5.3; or
 - (3) A forest project may be voluntarily terminated prior to the end of its minimum time commitment if the required quantities of compliance instruments are retired, as specified as specified in subchapter 3.5.3.

3.5.2. Identifying a Reversal

- (a) GHG emission reductions and GHG removal enhancements can be reversed if the stored carbon associated with them is released (back) to the atmosphere.
- (b) Provisions related to the disposition of a forest project after a reversal are set forth in section 95983 of the Regulation. These provisions dictate under what circumstances a forest project that undergoes an intentional or unintentional

reversal would be terminated and under what circumstances the forest project may continue without termination.

(c) To determine if a reversal has occurred, equation 3.1 must be applied.

Equation	3.1.	Identifying a	a Reversal
-----------------	------	---------------	------------

Evaluate: $(\Delta AC_{onsite} - \Delta BC_{onsite}) + (AC_{wp, y} - BC_{wp, y}) * 0.80 + SE_y$

Where,

 ΔAC_{onsite} = The change in actual onsite carbon since the last reporting period (MTCO₂e)

 ΔBC_{onsite} = The change in baseline onsite carbon since the last reporting period (MT CO_2e)

For improved forest management projects, where baseline onsite carbon stocks are averaged across all reporting periods, the value for ΔBC_{onsite} will be zero in all reporting periods except the first reporting period of the project.

AC_{wp,y} = Actual carbon in wood products produced in reporting period y that is projected to remain stored for at least 100 years (i.e., WP_{total, y} derived for actual harvest volumes following the requirements and methods in appendix C) (MT CO₂e)

 $BC_{wp,y}$ = Averaged annual baseline carbon in wood products that would have remained stored for at least 100 years (i.e., WP_{total, y} derived for baseline harvest volumes following the requirements and methods in appendix C) (MT CO₂e)

0.80 = Market responses to changes in wood product production. The general assumption in this protocol is that for every ton of reduced harvesting caused by a forest project, the market will compensate with an increase in harvesting of 0.2 tons on other lands.

 SE_y = Secondary effect GHG emissions caused by the project activity in reporting period y (MT CO_2e)

y = Reporting period

With:

 $\Delta AC_{onsite} = (AC_{onsite, y})(1 - CD_y) - (AC_{onsite, y-1})(1 - CD_{y-1})$

Where.

 $AC_{onsite,y}$ = Actual onsite carbon as inventoried for reporting period y (MT CO₂e)

 $AC_{onsite,y-1}$ = Actual onsite carbon as inventoried for reporting period y-1 (MT CO₂e) If y is the first reporting period of the offset project, the value for $AC_{onsite,y-1}$ will be zero.

CD_y = Appropriate confidence deduction for reporting period y, as determined in appendix A (%)

 CD_{y-1} = Appropriate confidence deduction for reporting period y-1, as determined in appendix A (%)

And:

 $\Delta BC_{onsite} = BC_{onsite, v-1}$

Where,

 $BC_{onsite,y}$ = Baseline onsite carbon as estimated for reporting period y (MT CO_2e)

 $BC_{onsite,y-1}$ = Baseline onsite carbon as estimated for reporting period y-1 (MT CO₂e) If y is the first reporting period of the offset project, the value for BC_{onsite,y-1} will be zero.

If result > 0, then the forest project has generated GHG emission reductions and GHG removal enhancements in the reporting period

If result < 0 and ARB or registry credits have previously been issued to the forest project, then a reversal has occurred, regardless of the cause of the decrease

If result < 0 and no ARB or registry credits have been issued to the forest project since its commencement date, then the result is treated as a "negative carryover" to GHG emission reduction calculations in subsequent reporting periods (variable N_{v-1} within equation 5.1)

3.5.3. Compensating for a Reversal

- (a) Requirements for compensating for unintentional reversals are set forth in section 95983 of the Regulation. Unintentional reversals are insured against by a forest buffer account, a holding account administered by ARB for ARB offset credits issued to forest projects.
 - (1) All forest projects must contribute a percentage of ARB offset credits to the Forest Buffer Account any time ARB offset credits are issued by ARB for verified GHG emission reductions and GHG removal enhancements. Each forest project's contribution is based on a project-specific risk rating, determined according to appendix D.
 - (2) If a forest project experiences an unintentional reversal of credited GHG emission reductions and GHG removal enhancements, ARB offset credits from the forest buffer account will be retired in an amount equal to the total amount of carbon that was reversed (measured in metric tons of CO₂e) according to the process identified in the Regulation.
- (b) Requirements for compensating for intentional reversals are set forth in section 95983 of the Regulation. If a forest project is terminated for any reason except an unintentional reversal, the forest owner(s) must replace any ARB offset credits that have previously been issued based on the requirements in the Regulation and the following provisions:

- (1) For a reforestation or avoided conversion project, a quantity of compliance instruments equal to the total number of ARB offset credits issued to the project over all preceding reporting periods must be retired; and
- (2) For an improved forest management project, a quantity of compliance instruments equal to the total number of ARB offset credits issued, and where applicable, all early action offset credits issued pursuant to section 95990(i) of the Regulation, to the project over all preceding reporting periods, multiplied by the appropriate compensation rate indicated in table 3.2 must be retired.

Table 3.2. Compensation Rate for Terminated Improved Forest Management Projects

Number of years that have elapsed between offset project commencement and the date of termination	Compensation Rate
0-5	1.40
>5-10	1.20
>10-20	1.15
>20-25	1.10
>25-50	1.05
>50	1.00

3.6. Offset Project Commencement

- (a) For this protocol, offset project commencement is defined as the date on which the earliest activity is first implemented that will lead to increased GHG emission reductions or GHG removal enhancements relative to the forest project's baseline. Only the following actions identify offset project commencement on the basis of project type:
 - (1) For a reforestation project whichever of the following actions occurs first denotes an offset project commencement date:
 - (A) Planting trees;
 - (B) Removing impediments to natural regeneration; or
 - (C) Initiating site preparation for the planting of trees.
 - (2) For an improved forest management project, one of the following actions must denote an offset project commencement date:

- (A) Submitting the offset project listing information specified in subchapter 7.1.
- (B) Transferring of property ownership to a public or private entity; or
- (C) Recordation of a conservation easement on the project area;
 - The recordation of a conservation easement may be used to denote the commencement date of pre-existing projects between December 31, 2006 and December 31, 2010.
 - Any previously recorded conservation easement may only be considered a Qualified Conservation Easement if it was recorded within one year prior to the identified project commencement date.
 - Any previously recorded conservation easement must still meet, or be modified to meet, all of the requirements contained in the definition in subchapter 1.2 in order to be considered "qualified."
- (3) For an avoided conversion project, the action is committing the project area to continued forest management and protection through recording a conservation easement with a provision to maintain the project area in forest cover or transferring the project area to public ownership.
- (b) Adequate documentation denoting the offset project commencement date must include, where applicable, deeds of trust, title reports, conservation easement documentation, dated forest management plans, and/or other relevant contracts or agreements.
- (c) Pursuant to section 95973(a)(2)(B) of the Regulation, compliance offset projects must have an offset project commencement date after December 31, 2006.

3.7. Project Crediting Period

- (a) The offset project crediting period is the period of time over which emission reductions are quantified for the purpose of determining creditable GHG emission reductions.
- (b) The offset project crediting period for this protocol is 25 reporting periods.
- (c) For this protocol, the initial crediting period begins on the first day of the first reporting period as identified in the first verified Offset Project Data Report

received by ARB or an Offset Project Registry approved pursuant to section 95986 of the Regulation.

3.8. Regulatory Compliance

- (a) An offset project must meet the regulatory compliance requirements set forth in section 95973(b) of the Regulation.
- (b) The Offset Project Operator or Authorized Project Designee is required to disclose in writing to the verifier any and all instances of non-compliance with any legal requirement associated with the project lands.

Chapter 4. Offset Project Boundary – Quantification Methodology

The GHG assessment boundary, or offset project boundary, delineates the GHG emission SSRs that must be included or excluded when quantifying the net changes in GHG emissions associated with the sequestration of carbon achieved by increasing and/or conserving forest carbon stocks. The following offset project boundaries apply to all forest projects on the basis of activity type:

4.1. Reforestation

- (a) Table 4.1 lists the SSRs for reforestation projects indicating which gases are included or excluded from the offset project boundary.
- (b) If an SSR is designated as a reservoir, GHG emission reductions and GHG removal enhancements are accounted for by quantifying changes in carbon stock levels. If an SSR is designated as a source or sink, GHG emission reductions and GHG removal enhancements are accounted for by quantifying changes in GHG emission or GHG removal enhancement rates, as described in the table.

Table 4.1. List of the greenhouse gas sinks, sources, and reservoirs for reforestation project

SSR	Description	Туре	Gas	Included/ Excluded	Quantification Method
Primary	Effect Sources,	Sinks, and	Reserv	voirs	
RF-1	Standing live tree carbon (carbon in above- and	Reservoir	CO ₂	Included	Baseline: Modeled based on initial field inventory measurements
	below-ground portions of living trees)				Project: Measured by field measurements and updating forest carbon inventory

RF-2	Shrubs and herbaceous understory carbon	Reservoir	CO ₂	Included/Excluded	Baseline: Pre-existing vegetation is modeled based on initial field inventory Project: N/A. Carbon pool is excluded from project scenario. Removal of brush is quantified in secondary emissions
RF-3	Standing dead tree carbon (carbon in all portions of dead, standing trees)	Reservoir	CO ₂	Included	Baseline: Modeled based on initial field inventory measurements Project: Measured by updating forest carbon inventory
RF-4	Lying dead wood carbon	Reservoir	CO ₂	Excluded	Baseline: N/A Project: N/A
RF-5	Litter and duff carbon (carbon in dead plant material)	Reservoir	CO ₂	Excluded	Baseline: N/A Project: N/A
RF-6	Soil carbon	Reservoir	CO ₂	Included/excluded: Soil carbon must be included in the Offset Project Boundary if any of the following occur: Site preparation activities involve deep ripping, furrowing, or plowing where soil disturbance exceeds (or is expected to exceed from the baseline characterization and modeling) 25 percent of the project area over the project life, or Mechanical site preparation activities are not conducted on contours. No crediting of increased soil carbon is allowed.	Baseline: Modeled based on initial field inventory measurements Project: Measured by updating forest carbon inventory
RF-7	Carbon in in- use forest products	Reservoir	CO ₂	Included	Baseline: Estimated from modeled harvesting volumes Project: Estimated from measured harvesting volumes

	Forest product carbon in landfills				Baseline: Estimated from modeled harvesting volumes Project: Estimated from measured harvesting volumes
RF-9	Biological emissions from site preparation activities	Source	CO ₂	Included: Biological emissions from site preparation are not quantified separately, but rather are captured by measuring changes in included carbon reservoirs	Baseline: N/A Project: Quantified based on measured carbon stock changes in included reservoirs (SSRs #RF-2 and #RF-6)
RF-10	Mobile combustion emissions from site	Source	CO ₂	Included	Baseline: N/A Project: Estimated using default emission factors
	preparation activities		CH₄	Excluded	Baseline: N/A Project: N/A
			N ₂ O	Excluded	Baseline: N/A Project: N/A
RF-11	Mobile combustion emissions	Source	CO ₂	Excluded	Baseline: N/A
	from ongoing project operation &		CH ₄	Excluded	Project: N/A Baseline: N/A Project: N/A
	maintenance		N ₂ O	Excluded	Baseline: N/A
RF-12	Stationary combustion	Source	CO ₂	Excluded	Project: N/A Baseline: N/A
	emissions from ongoing project operation &		CH ₄	Excluded	Project: N/A Baseline: N/A Project: N/A
	maintenance		N ₂ O	Excluded	Baseline: N/A Project: N/A
RF-13	Biological emissions from clearing of forestland outside the project area	Source	CO ₂	Included	Baseline: N/A Project: Estimated using default land-use conversion factors for non-project land

RF-14	Biological emissions/ removals from changes in harvesting on forestland outside the project area	Source / Sink	CO ₂	Excluded	Baseline: N/A Project: N/A
RF-15	Combustion emissions from	Source	CO ₂	Excluded	Baseline: N/A Project: N/A
	production, transportation,		CH ₄	Excluded	Baseline: N/A
	and disposal of forest products		N ₂ O	Excluded	Project: N/A Baseline: N/A
RF-16	Combustion emissions	Source	CO ₂	Excluded	Project: N/A Baseline: N/A
	from				Project: N/A
	production, transportation,		CH ₄	Excluded	Baseline: N/A
	and disposal		11.0		Project: N/A
	of alternative materials to		N ₂ O	Excluded	Baseline: N/A
	forest products				Project: N/A
RF-17	Biological emissions from decomposition of forest products	Source	CO ₂	Included	Baseline: Quantified as a component of calculating carbon stored for 100 years in wood products (SSR #RF-7) and landfills (SSR #RF-8) Project: Quantified as a component of calculating
					carbon stored for 100 years in wood products (SSR #RF-7) and landfills (SSR #RF-8)
			CH₄	Excluded	Baseline: N/A
			N ₂ O	Excluded	Project: N/A Baseline: N/A
					Project: N/A

4.2. Improved Forest Management

- (a) Table 4.2 lists the SSRs for improved forest management projects indicating which gases are included or excluded from the offset project boundary.
- (b) If an SSR is designated as a reservoir, GHG emission reductions and GHG removal enhancements are accounted for by quantifying changes in carbon stock levels. If an SSR is designated as a source or sink, GHG emission reductions

and GHG removal enhancements are accounted for by quantifying changes in GHG emission or GHG removal enhancement rates, as described in the table.

Table 4.2. List of the greenhouse gas sinks, sources, and reservoirs for reforestation project

	tation project				
SSR	Description	Туре	Gas	Included/ Excluded	Quantification Method
Primary	Effect Sources,				
IFM-1	Standing live tree carbon (carbon in	Reservoir	CO ₂	Included	Baseline: Modeled based on initial field inventory measurements
	above- and below-ground portions of living trees)				Project: Measured by field measurements and updating forest carbon inventory
IFM-2	Shrubs and herbaceous understory carbon	Reservoir	CO ₂	Excluded	Baseline: N/A Project: N/A
IFM-3	Standing dead tree carbon (carbon in all portions of dead, standing	Reservoir	CO ₂	Included	Baseline: Modeled based on initial field inventory measurements Project: Measured by updating forest carbon inventory
	trees)				Torest carbon inventory
IFM-4	Lying dead wood carbon	Reservoir	CO ₂	Excluded	Baseline: N/A
IFM-5	Litter and duff	Reservoir	60	Excluded	Project: N/A Baseline: Modeled based on initial
IFIVI-3	carbon (carbon in dead plant material)	Reservoir	CO ₂	Excluded	field inventory measurements Project: Measured by updating forest carbon inventory
IFM-6	Soil carbon	Reservoir	CO ₂	Included/ Excluded	Baseline: Modeled based on initial
				Soil carbon must be included in the Offset Project Boundary, if any of the following activities occur: Site preparation	field inventory measurements Project: Measured by updating forest carbon inventory
				activities involve deep ripping, furrowing, or plowing where soil disturbance exceeds (or is	
				expected to exceed from the baseline	
				characterization and modeling) 25 percent of the project area over	
				the project life, or	

	Description	Type	Gas	Included/ Excluded	Quantification Method
				 Mechanical site preparation activities are not conducted on contours. No crediting of increased soil carbon is allowed. 	
	Carbon in in- use forest products	Reservoir	CO ₂	Included	Baseline: Estimated from modeled harvesting volumes Project: Estimated from measured harvesting volumes
	Forest product carbon in landfills	Reservoir	CO ₂	Excluded when project harvesting exceeds baseline Included when project harvesting is below baseline	Baseline: Estimated from modeled harvesting volumes Project: Estimated from measured harvesting volumes
Secondar	y Effect Source	s, Sinks, ar	nd Res	ervoirs	
	Biological emissions from site preparation activities	Source	CO ₂	Included Biological emissions from site preparation are not quantified separately, but rather are captured by measuring changes in included carbon reservoirs	Baseline: N/A Project: Quantified based on measured carbon stock changes in included reservoirs (SSR #IFM-6, where applicable)
	Mobile combustion emissions	Source	CO ₂	Excluded	Baseline: N/A Project: N/A
	from site preparation activities		CH₄	Excluded	Baseline: N/A Project: N/A
			N ₂ O	Excluded	Baseline: N/A Project: N/A
	Mobile combustion emissions	Source	CO ₂	Excluded	Baseline: N/A Project: N/A
	from ongoing project operation &		CH₄	Excluded	Baseline: N/A Project: N/A
	maintenance		N ₂ O	Excluded	Baseline: N/A Project: N/A.
	Stationary combustion emissions	Source	CO ₂	Excluded	Baseline: N/A Project: N/A
	from ongoing project operation &		CH₄	Excluded	Baseline: N/A Project: N/A

SSR	Description	Туре	Gas	Included/ Excluded	Quantification Method
	maintenance		N ₂ O	Excluded	Baseline: N/A
					Desired N/A
IFM-13	Piological	Source	CO.	Excluded	Project: N/A Baseline: N/A
IFIVI-13	Biological emissions	Source	CO ₂	Excluded	baseline. N/A
	from clearing				Project: N/A
	of forestland				·
	outside the				
IFM-14	project area Biological	Source /	CO ₂	Included / Excluded	Baseline: N/A
11 101 14	emissions/	Sink	002	moladed / Excided	Bascille. 14/A
	removals from				Project: Estimated using a default
	changes in				20% "leakage" factor applied to the
	harvesting on forestland				difference in harvest volume relative to baseline
	outside the				relative to baseline
	project area				
IFM-15	Combustion	Source	CO ₂	Excluded	Baseline: N/A
	emissions from				Project: N/A
	production,		CH ₄	Excluded	Baseline: N/A
	transportation,				
	and disposal				Project: N/A
	of forest products		N ₂ O	Excluded	Baseline: N/A
	p. 5 a a 5 i				Project: N/A
IFM-16	Combustion	Source	CO ₂	Excluded	Baseline: N/A
	emissions				Drainet N/A
	from production,		CH₄	Excluded	Project: N/A Baseline: N/A
	transportation,		0114	Exolucia	Baseline. 14/7
	and disposal				Project: N/A
	of alternative materials to		N_2O	Excluded	Baseline: N/A
	forest				Project: N/A
	products				1 10,000.14/71
IFM-17	Biological	Source	CO ₂	Included	Baseline: Quantified as a
	emissions				component of calculating carbon
	from decomposition				stored for 100 years in wood products (SSR #IFM-7) and
	of forest				landfills (SSR #IFM-8)
	products				, , , , ,
					Project: Quantified as a component
					of calculating carbon stored for 100 years in wood products (SSR
					#IFM-7) and landfills (SSR #IFM-8)
			CH ₄	Excluded	Baseline: N/A
					Project: N/A
			N ₂ O	Excluded	Project: N/A Baseline: N/A
			120		
					Project: N/A

4.3. Avoided Conversion

- (a) Table 4.3 lists the SSRs for avoided conversion projects indicating which gases are included or excluded from the offset project boundary.
- (b) If an SSR is designated as a reservoir, GHG emission reductions and GHG removal enhancements are accounted for by quantifying changes in carbon stock levels. If an SSR is designated as a source or sink, GHG emission reductions and GHG removal enhancements are accounted for by quantifying changes in GHG emission or GHG removal enhancement rates, as described in the table.

Table 4.3. List of the greenhouse gas sinks, sources, and reservoirs for reforestation project

SSR	Description	Туре	Gas	Included/ Excluded	Quantification Method
Primary	Effect Sources,	Sinks, and	Reser	voirs	
AC-1	Standing live tree carbon (carbon in above- and below-ground portions of living trees)	Reservoir	CO ₂	Included	Baseline: Modeled based on initial field inventory measurements and expected land-use conversion rates Project: Measured by field measurements and updating forest carbon inventory
AC-2	Shrubs and herbaceous understory carbon	Reservoir	CO ₂	Excluded	Baseline: N/A Project: N/A
AC-3	Standing dead tree carbon (carbon in all portions of dead, standing trees)	Reservoir	CO ₂	Included	Baseline: Modeled based on initial field inventory measurements and expected land-use conversion rates Project: Measured by updating forest carbon inventory
AC-4	Lying dead wood carbon	Reservoir	CO ₂	Excluded	Baseline: N/A Project: N/A
AC-5	Litter and duff carbon (carbon in dead plant material)	Reservoir	CO ₂	Excluded	Baseline: N/A Project: N/A
AC-6	Soil carbon	Reservoir	CO ₂	Included/ Excluded Soil carbon must be included in the Offset Project Boundary, if any of the following activities occur: Site preparation activities involve deep ripping, furrowing, or	Baseline: Modeled based on initial field inventory measurements and expected land-use conversion rates Project: Measured by updating forest carbon inventory

SSR	Description	Туре	Gas	Included/ Excluded	Quantification Method
				plowing where soil disturbance exceeds (or is expected to exceed from the baseline characterization and modeling) 25 percent of the project area over the project life, or • Mechanical site preparation activities are not conducted on contours No crediting of increased soil carbon is allowed.	
AC-7	Carbon in in- use forest products	Reservoir	CO ₂	Included	Baseline: Estimated from modeled harvesting volumes Project: Estimated from measured harvesting volumes
AC-8	Forest product carbon in landfills	Reservoir	CO ₂	Excluded when project harvesting exceeds baseline Included when project harvesting is below baseline	Baseline: Estimated from modeled harvesting volumes Project: Estimated from measured harvesting volumes
Second	ary Effect Sourc	es. Sinks. a	nd Res		
AC-9	Biological emissions from site preparation activities	Source	CO ₂	Included Biological emissions from site preparation are not quantified separately, but rather are captured by measuring changes in included carbon reservoirs	Baseline: N/A Project: Quantified based on measured carbon stock changes in included reservoirs (SSR #AC-6, where applicable)
AC-10	Mobile combustion emissions	Source	CO ₂	Excluded	Baseline: N/A Project: N/A
	from site preparation activities		CH₄	Excluded	Baseline: N/A Project: N/A
			N ₂ O	Excluded	Baseline: N/A Project: N/A
AC-11	Mobile combustion emissions	Source	CO ₂	Excluded	Baseline: N/A Project: N/A

SSR	Description	Туре	Gas	Included/ Excluded	Quantification Method
	from ongoing		CH ₄	Excluded	Baseline: N/A
	project operation &				Project: N/A
	maintenance		N ₂ O	Excluded	Baseline: N/A
					Project: N/A
AC-12	Stationary	Source	CO ₂	Excluded	Baseline: N/A
	combustion emissions				Project: N/A
	from ongoing		CH₄	Excluded	Baseline: N/A
	project operation &				Project: N/A
	maintenance		N ₂ O	Excluded	Baseline: N/A
					Project: N/A
AC-13	Biological	Source	CO ₂	Included	Baseline: N/A
	emissions from clearing				Project: Estimated using default
	of forestland				forestland conversion factors
	outside the project area				
AC-14	Biological emissions/	Source / Sink	CO ₂	Excluded	Baseline: N/A
	removals from	SIIIK			Project: N/A
	changes in harvesting on				
	forestland				
	outside the project area				
AC-15	Combustion	Source	CO ₂	Excluded	Baseline: N/A
	emissions from				Project: N/A
	production,				
	transportation, and disposal		CH ₄	Excluded	Baseline: N/A
	of forest				Project: N/A
	products		N ₂ O	Excluded	Baseline: N/A
					Project: N/A
AC-16	emissions from	Source	CO ₂	Excluded	Baseline: N/A
					Project: N/A
	production, transportation,		CH ₄	Excluded	Baseline: N/A
	and disposal				Project: N/A
	of alternative materials to		N ₂ O	Excluded	Baseline: N/A
	forest				Project: N/A
	products				

SSR	Description	Туре	Gas	Included/ Excluded	Quantification Method
AC-17	Biological emissions from decomposition of forest products	Source	CO ₂	Included	Baseline: Quantified as a component of calculating carbon stored for 100 years in wood products (SSR #AC-7) and landfills (SSR #AC-8) Project: Quantified as a component of calculating carbon stored for 100 years in wood products (SSR #AC-7) and landfills (SSR #AC-8)
			CH₄	Excluded	Baseline: N/A Project: N/A
			N ₂ O	Excluded	Project: N/A Project: N/A Decomposition of forest is not expected to be a significant source of N ₂ O emissions.

Chapter 5. Quantifying GHG Emission Reductions and GHG Removal Enhancements – Quantification Methodology

- (a) Offset Project Operators and Authorized Project Designees must use the activity type-specific quantification methods provided in this protocol to:
 - (1) Estimate baseline onsite carbon stocks;
 - (2) Estimate baseline carbon in harvested wood products;
 - (3) Determine actual onsite carbon stocks;
 - (4) Determine actual carbon in harvested wood products;
 - (5) Calculate the forest project's secondary effect; and
 - (6) Determine applicable confidence deductions and discount factors.
- (b) The length of time over which GHG emission reductions are quantified is called the "reporting period". GHG emission reductions must be quantified over a consecutive twelve month period, except the first reporting period which may cover a period of 6 to 24 consecutive months as allowed for in the Regulation.
- (c) All forest project types must quantify the net GHG emission reductions and GHG removal enhancements eligible for offset crediting for each reporting period using equation 5.1. Net GHG emission reductions and GHG removal enhancements must be quantified and reported in metric tons of CO₂e.

Equation 5.1. Net GHG Reductions and GHG Removal Enhancements $QR_v = [(\Delta AC_{onsite} - \Delta BC_{onsite}) + (AC_{wp,v} - BC_{wp,v}) * 0.80 + SE_v] * (1 - ACD) + N_{v-1}$ Where. QR_{ν} = Quantified GHG emission reductions and GHG removal enhancements for reporting period y (MT CO₂e) = Reporting period ΔAC_{onsite} = The change in actual onsite carbon since the last reporting period (MTCO₂e) = The change in baseline onsite carbon since the last reporting period (MT ΔBC_{onsite} CO₂e) For improved forest management projects, where baseline onsite carbon stocks are averaged across all reporting periods, the value for ΔBC_{onsite} will be zero in all reporting periods except the first reporting period of the project. $AC_{wp,y}$ Actual carbon in wood products produced in reporting period y that is projected to remain stored for at least 100 years (i.e., WP_{total v} derived for actual harvest volumes following the requirements and methods in appendix C) (MT CO₂e) $BC_{wp,y}$ = Averaged annual baseline carbon in wood products that would have remained stored for at least 100 years (i.e., WP_{total, y} derived for baseline harvest volumes following the requirements and methods in appendix C) (MT CO₂e) 0.80 = Market responses to changes in wood product production. The general assumption in this protocol is that for every ton of reduced harvesting caused by a forest project, the market will compensate with an increase in harvesting of 0.2 tons on other lands. SE_v = Secondary effect GHG emissions caused by the project activity in reporting period y (MT CO₂e) ACD = Avoided conversion project discount factor, determined in equation 5.11 (%) N_{y-1} = Any negative carryover from the prior reporting period (MT CO₂e) Occurs when total quantified GHG emission reductions are negative prior to the issuance of any ARB offset credits for the project. With: = $(AC_{onsite, y})(1 - CD_y) - (AC_{onsite, v-1})(1 - CD_{v-1})$ ΔAC_{onsite} Where, AC_{onsite.v} Actual onsite carbon as inventoried for reporting period y (MT CO₂e) $AC_{onsite,v-1}$ = Actual onsite carbon as inventoried for reporting period y-1 (MT CO₂e) If y is the first reporting period of the offset project, the value for AC_{onsite,v-1} will be zero. = Appropriate confidence deduction for reporting period y, as determined in CD_{ν} appendix A (%) = Appropriate confidence deduction for reporting period v-1, as determined in CD_{v-1} appendix A (%) And:

∆ BC_{onsite}

 $= BC_{onsite,v} - BC_{onsite,v-1}$

Where,

 $BC_{onsite,y}$ = Baseline onsite carbon as estimated for reporting period y (MT CO₂e)

 $BC_{onsite,y-1}$ = Baseline onsite carbon as estimated for reporting period y-1 (MT CO₂e) If y is the first reporting period of the offset project, the value for BC_{onsite,y-1} will

be zero.

5.1. Reforestation Projects

5.1.1. Estimating Baseline Onsite Carbon Stocks

The Offset Project Operator or Authorized Project Designee for a reforestation project must estimate baseline onsite carbon stocks according to the following methodology:

- (a) Provide a qualitative characterization of the likely vegetative conditions and activities that would have occurred without the project. The qualitative characterization must:
 - (1) Take into consideration any laws, statutes, regulations, or other legal mandates that would require reforestation on the project area;
 - (2) Include an assessment of the commercial value of trees within the project area over the next 30 years; and
 - (3) Be used as the basis for modeling baseline carbon stocks per subchapter 5.1.1(c).
- (b) Inventory the carbon stocks in each of the forest project's required carbon pools (identified in table 4.1), following the requirements in appendix A.
 - (1) For carbon pools that will be affected by site preparation, the inventory must be conducted prior to any site preparation activities. For those carbon pools that are affected by site preparation, provide an estimate of initial carbon stocks by:
 - (A) Measuring carbon stocks using 20 sample plots located in the portion of the project area containing the greatest amount of biomass in the pool that will be affected;
 - (B) Stratifying (classifying) the project area into similar densities and measuring stocks within the affected carbon pools using 20 sample plots per density class; or
 - (C) Measuring the affected carbon stocks based on a grid system across the project area.

- (2) For carbon stocks not affected by site preparation, the inventory may be deferred until a reforestation project's submission of the Offset Project Data Report that will undergo the second site-visit verification. If deferred, an estimated inventory of the all required carbon stocks at the time of the forest project's offset project commencement date must prepared for the Offset Project Data Report that will undergo the second site-visit verification by:
 - (A) Assuming standing dead tree carbon stocks at the offset project commencement date were equal to the standing dead tree carbon stocks measured and verified at the second verification; and
 - (B) Using an approved growth model or a stand table projection methodology, as described in appendix B, to derive an estimate of standing live tree carbon stocks in pre-existing trees (i.e., those not planted as part of the forest project) at the offset project commencement date. The approved growth model or stand table projection used for the estimate must produce a result within 5 percent of current inventory data for pre-existing trees.
- (c) Model the carbon stock change in each of the forest project's required onsite carbon pools (identified in table 4.1) associated with pre-existing trees in the project area (i.e., those not planted as part of the forest project) for 100 years following the forest project's commencement date. The model must:
 - (1) Follow the requirements and methods in appendix B; and
 - (2) Incorporate all conditions and constraints specified in the qualitative characterization.
- (d) The baseline for a forest project under this version of the protocol is valid for the duration of the project life following a successful initial verification where the offset project receives a positive verification statement.
 - (1) If correctable errors to the baseline are detected in subsequent verifications, the baseline must be adjusted prior to a verification statement being issued. The corrected baseline would then supersede the originally verified baseline for the purpose of determining GHG emission reductions and GHG removal enhancements going forward.

- (A) Previously issues ARB offset credits will be subject to the invalidation provisions in section 95985 of the Regulation.
- (B) In no case will additional ARB offset credit be issued.
- (2) If a forest project seeks renewal of its crediting period, the Offset Project Operator or Authorized Project Designee must conform to the most recent version of the Compliance Offset Protocol. Any changes in the baseline that result from the use of the most recent version of the Compliance Offset Protocol that affect GHG emission reductions or removal enhancements from the previous crediting period are not subject to invalidation or additional crediting.

5.1.2. Estimating Baseline Carbon in Harvested Wood Products

If harvesting of the pre-existing trees would be expected to occur in the baseline, the Offset Project Operator or Authorized Project Designee for a reforestation project must:

- (a) In conjunction with modeling baseline onsite carbon stocks described in subchapter 5.1.1:
 - (1) Forecast the harvesting of pre-existing trees from within the project area that would have occurred in the baseline, following the requirements of appendix B;
 - (2) Derive the amount of carbon in standing live and standing dead trees (whole tree including belowground biomass and bark) from the growth and harvesting model which would have been harvested in each reporting period of the 100 year baseline for the purpose of producing wood products; trees of noncommercial sizes and species are excluded; and
 - (3) Calculate the average annual amount of carbon that would have been harvested in the baseline (BC_{hv.n} in equations C.8 and C.17).
- (b) On an annual basis, determine the amount of carbon in standing live and standing dead trees (bole only, excluding bark) that would have been harvested during the reporting period for the purpose of producing wood products and would have remained stored in wood products over 100 years, following the

requirements and methods in appendix C; trees of noncommercial sizes and species are excluded.

5.1.3. Determining Actual Onsite Carbon Stocks

For each reporting period after the completion of an estimated inventory of all required carbon stocks, the Offset Project Operator or Authorized Project Designee for a reforestation project must determine the forest project's actual onsite carbon stocks by updating the project area's forest carbon inventory according to the following methodology:

- (a) Incorporate any new forest inventory data obtained during the previous reporting period into the inventory estimate. Any plots sampled during the previous reporting period must be incorporated into the inventory estimate;
- (b) Use an approved model to "grow" (project forward) prior-year data from existing forest inventory plots to the current reporting year, per the requirements of appendix B;
- (c) Update the forest inventory estimate for harvests and/or disturbances that have occurred during the previous reporting period; and
- (d) Apply an appropriate confidence deduction for the inventory based on its statistical uncertainty, following the requirements and methods in appendix A.

5.1.4. Determining Actual Carbon in Harvested Wood Products

For each reporting period after the completion of an estimated inventory of all required carbon stocks, the Offset Project Operator or Authorized Project Designee for a reforestation project must determine the forest project's actual carbon in harvested wood products according to the following methodology:

(a) Based on harvest volumes determined in subchapter 5.1.3 and using the same volume and biomass equations used to calculate biomass in live trees and estimate baseline onsite carbon stocks, determine the actual amount of carbon in standing live and standing dead trees (whole tree including belowground biomass and bark) harvested from within the project area during the reporting period for the purpose of producing wood products; trees of noncommercial sizes and species are excluded (AC_{hv,n} in equations C.8 and C.17).

(b) Determine the amount of carbon in standing live and standing dead trees (bole only, excluding bark) that is harvested during the reporting period for the purpose of producing wood products and will remain stored in wood products over 100 years, following the requirements and methods in appendix C; trees of noncommercial sizes and species are excluded.

5.1.5. Calculating Secondary Effects

For each reporting period after the completion of an estimated inventory of all required carbon stocks, the Offset Project Operator or Authorized Project Designee for a reforestation project must quantify the secondary effects associated with the project.

- (a) Secondary effects will almost always be negative (i.e., they will reflect an increase in GHG emissions caused by the offset project). For reforestation projects, significant secondary effects can arise from:
 - Mobile combustion emissions associated with machinery used in site preparation; and
 - (2) The shifting of cropland or grazing activities to forestland outside the project area (which may be both a market and/or physical response to the project activity).
- (b) If the addition of negative secondary effect emissions results in a negative amount for total net quantified GHG emission reductions and GHG removal enhancements in the first reporting period (QR₁), the negative amount must be carried over into future reporting periods (N_{y-1} in equation 5.1) until sufficient GHG emission reductions and GHG removal enhancements are accrued to achieve a positive balance. Negative GHG emission reductions and GHG removal enhancements due to site preparation emissions are *not* considered a reversal.
- (c) Emissions due to mobile combustion from site preparation must be quantified using equation 5.2 and the appropriate standard emission factor from table 5.1 corresponding to the level of brush cover on the project area.

Equation 5.2. Combustion Emissions Associated with Site Preparation

 $MC_y = (-1) \times (EF_{mc} \times PA)$

Where,

 MC_y = Secondary effect emissions due to mobile combustion from site preparation in

reporting period y (MT CO₂e)

 EF_{mc} = Mobile combustion emission factor from table 5.1 (MT CO₂e/acre)

y =Reporting period

PA = The size of the project area (acres)

Table 5.1. Mobile Combustion Emissions for Reforestation Projects

SITE PREP - REFORESTATION PROJECTS Emissions Associated with Mobile Combustion				
Average Metric Tons CO₂e per Acre				
Light	Medium	Heavy		
0-25% Brush Cover	>25-50% Dense Brush Cover	>50% Brush Cover, Stump Removal		
0.090	0.202	0.429		

- (d) Emissions from shifting cropland and grazing activities must be quantified using equation 5.3 and the appropriate leakage risk percentage for the project by following the decision tree in figure 5.1.
- (e) The leakage risk percentage is determined once, at offset project commencement, and remains constant for the duration of the project life.

Equation 5.3. Emissions from Shifting Cropland and Grazing Activities

 $AS_y = (-1) \times L \times (\Delta AC_{onsite} - \Delta BC_{onsite})$

Where,

 AS_y = Secondary effect emissions due to shifting of cropland or grazing activities

in reporting period y (MT CO_2e)

L = Leakage risk percentage, as determined from figure 5.1 (%)

y = Reporting period

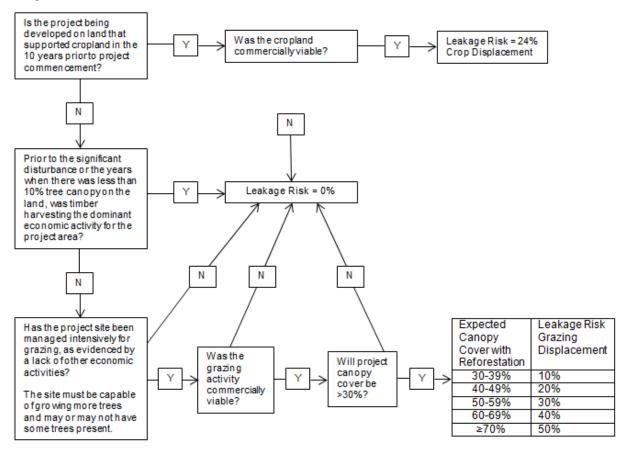
 ΔAC_{onsite} = Annual difference in actual onsite carbon as defined in equation 5.1 (MT

CO₂e)

 ΔBC_{onsite} = Annual difference in baseline onsite carbon as defined in equation 5.1 (MT

CO₂e)

Figure 5.1. Activity Shifting Leakage Risk Assessment for Reforestation Projects



(f) Secondary effects must be quantified using equation 5.4.

Equation 5.4. Total Secondary Effect Emissions $SE_y = MIN[(AS_y + MC_y), 0]$ Where, $SE_y = Secondary \text{ effect GHG emissions caused by the project activity in reporting period y (MT CO₂e) y = Reporting period MIN = The lowest value in the set of values being evaluated. <math display="block">AS_y = Secondary \text{ effect emissions due to shifting of cropland or grazing activities in reporting period y (MT CO₂e)$ $MC_y = Secondary \text{ effect emissions due to mobile combustion from site preparation in reporting period y (MT CO₂e)$

5.2. Improved Forest Management Projects

(a) Improved forest management projects that take place on private land – or on land that is transferred to public ownership at the time the project is initiated –

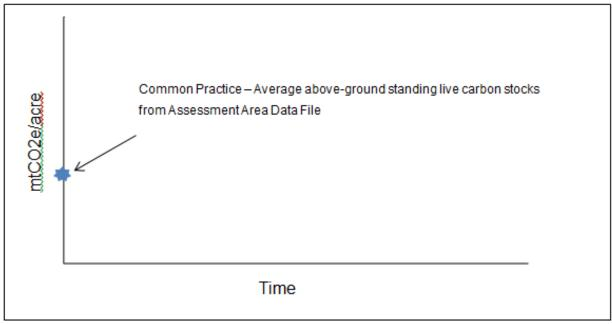
- must estimate baseline onsite carbon stocks following the requirements and procedures in subchapter 5.2.1.
- (b) Improved forest management projects that take place on land that was publicly owned prior to the offset project commencement date must estimate baseline onsite carbon stocks following the requirements and procedures in subchapter 5.2.2.
- (c) Requirements for determining baseline carbon in harvested wood products, determining actual onsite carbon stocks, determining actual carbon in harvested wood products, and quantifying secondary effects are the same for all improved forest management projects.

5.2.1. Estimating Baseline Onsite Carbon Stocks - Private Land

The Offset Project Operator or Authorized Project Designee for an improved forest management project on private land must estimate baseline onsite carbon stocks according to the following methodology:

- (a) Conduct an inventory of the onsite carbon stocks in each of the forest project's required onsite carbon pools (identified in table 4.2) following the requirements in appendix A. Develop distinct inventories for:
 - (1) Initial above-ground standing live tree carbon stocks;
 - (2) Initial below-ground standing live tree carbon stocks;
 - (3) Initial standing dead tree carbon stocks (above-ground and below-ground standing dead tree carbon may be combined); and
 - (4) Soil carbon stocks, if soil is an included carbon pool per table 4.2.
- (b) Calculate the initial above-ground standing live tree carbon stocks per acre within the project area expressed in MT CO₂e (ICS) by:
 - (1) Identifying the total metric tons of CO₂e contained in the initial above-ground standing live tree carbon stocks within the project area; and
 - (2) Dividing this amount by the number of acres in the project area.
- (c) Following the requirements of appendix F, identify the common practice (CP) value for the project area from the Assessment Area Data File associated with this protocol version available in the Forest Offset Protocol Resources section of ARB's website.

Figure 5.2. Common Practice as a Reference Point for Baseline Estimation



- (d) Determine if the ICS is above or below the CP value and calculate the minimum baseline level for above-ground standing live tree carbon stocks (MBL) accordingly.
 - (1) If ICS is above CP, determine MBL using equation 5.5:

Equation 5.5. Determining the Minimum Baseline Level Where Initial Carbon Stocks Are Above Common Practice MBL = MAX(CP, MIN(ICS, CP + ICS - WCS))Where, MAXThe highest value in the set of values being evaluated MIN The lowest value in the set of values being evaluated Minimum baseline level for above-ground standing live tree carbon stocks (MT MBL CO₂e/acre) Common Practice (MT CO₂e/acre) CP ICS Initial above-ground standing live tree carbon stocks per acre within the project area (MT CO₂e/acre) WCS The weighted average above-ground standing live tree carbon stocks per acre within the LMU containing the project area (MT CO₂e/acre)

(2) If ICS is below or equal to CP, determine MBL using equation 5.6:

Equation 5.6. Determining the Minimum Baseline Level Where Initial Carbon Stocks Are Below or Equal to Common Practice

MBL = MAX (MAX (HSR, ICS), MIN (CP, WCS))

Where,

MAX = The highest value in the set of values being evaluated

MIN = The lowest value in the set of values being evaluated

MBL = Minimum baseline level for above-ground standing live tree carbon stocks (MT

CO₂e/acre)

HSR = The "high stocking reference" for the project area (MT CO₂e/acre)

CP = Common practice (MT $CO_2e/acre$)

ICS = Initial above-ground standing live tree carbon stocks per acre within the project

area (MT CO₂e/acre)

WCS = The weighted average above-ground standing live tree carbon stocks per acre

for all forest owner(s) (and affiliate) landholdings within the same logical

management unit as the project area (MT CO₂e/acre)

- (3) Determine the weighted average above-ground standing live tree carbon stocks per acre (WCS) for all forest owner(s) and affiliate(s) landholdings within the same logical management unit (LMU) as the project area. For the purposes of defining the LMU, an affiliate means any person or entity that, directly or indirectly through one or more intermediaries, controls, is controlled by, or is under common control by the forest owner(s), including any general or limited partnership in which the forest owner(s) is a partner and any limited liability company in which the forest owner(s) is a member. For the purposes of this definition, "control" means the possession, direct or indirect, of the power to direct or cause the direction of the management and polices of a person, whether through the ownership of voting securities, by contract or otherwise. For the purposes of this definition, "person" means an individual or a general partnership, limited liability partnership, joint venture, trust, business trust, cooperative or association or any other legally-recognized entity. To determine the WCS, the Offset Project Operator or Authorized Project Designee must:
 - 1. Identify the LMU according to the definition in subchapter 1.2;
 - 2. If an explicit, existing LMU containing the project area cannot be identified, the LMU must be defined by identifying all lands where

- the forest owner(s) and its affiliate(s) either own in fee or hold timber rights within the same assessment area(s) covered by the project area;
- To calculate WCS, estimate the above-ground standing live tree carbon stocks per acre for the entire LMU containing the project area, including the project area itself;
- If sufficient inventory data for LMU lands exist to quantify aboveground standing live tree carbon stocks for the entire LMU, then equation 5.7 must be used to calculate WCS; and
- 5. If sufficient inventory data is not available for the LMU, a stratified vegetation-type analysis must be used to calculate WCS. To conduct this analysis, all landholdings within the LMU, including the project area, must be divided into vegetation types and size class/canopy cover categories as delimited in table 5.2 with a resolution for classification no greater than 40 acres. Each vegetation class has a "carbon rating" provided in table 5.2. WCS must be calculated using the ratio of average carbon stocking on LMU lands relative to carbon stocking on project area lands (referred to as the "stratified carbon weighting factor" or SWF) using equations 5.7, 5.8, and 5.9; and

Equation 5.7. Formula for WCS Using Inventory Data

$$|If\left|\left(1 - \frac{ECS}{ICS}\right)\right| \le 0.2, then WCS = ICS$$

If
$$\left| \left(1 - \frac{ECS}{ICS} \right) \right| > 0.2$$
, then $WCS = \frac{ICS \cdot PA + ECS \cdot EA}{PA + EA}$

Where,

WCS = The weighted average above-ground standing live tree carbon stocks per acre within the LMU containing the project area (MT CO₂e/acre)

ICS = Initial above-ground standing live tree carbon stocks per acre within the project area (MT CO₂e/acre)

ECS = Above-ground standing live tree carbon stocks per acre within the LMU but excluding the project area, as determined from existing inventory data (MT CO₂e/acre)

PA = Size of the project area (acres)

EA = Size of the LMU, excluding the Project Area (acres)

Equation 5.8. Formula for WCS Using Stratified Vegetation-Type Analysis

 $|If|(1-SWF)| \leq 0.2$, then WCS = ICS

$$|If |(1 - SWF)| > 0.2$$
, then $WCS = \frac{(ICS \cdot PA) + (SWF \cdot ICS \cdot EA)}{PA + EA}$

Where,

WCS = The weighted average above-ground standing live tree carbon stocks per acre

within the LMU containing the project area (MT CO₂e/acre)

ICS = Initial above-ground standing live tree carbon stocks per acre within the project

area (MT CO₂e/acre)

SWF = The stratified carbon weighting factor for the LMU (from equation 5.9 below)

(MT CO₂e)

PA = Size of the project area (acres)

EA = Size of the LMU, excluding the project area (acres)

Equation 5.9. Formula for LMU Stratified Carbon Weighting Factor (SWF)

$$SWF = \frac{\sum_{i} (EA_{i} \cdot CR_{i})}{\sum_{i} EA_{i}} \div \frac{\sum_{i} (PA_{i} \cdot CR_{i})}{\sum_{i} PA_{i}}$$

Where,

SWF = The stratified carbon weighting factor for the LMU (MT CO_2e)

 PA_i = Acres of the project area in forest vegetation type i (from table 5.2) (acres)

 EA_i = Acres of the LMU, excluding the project area, in forest vegetation type i (from

table 5.2) (acres)

 CR_i = Carbon rating for forest vegetation type *i* (from table 5.2) (MT CO_2e)

Table 5.2. Vegetation Classes for Stratification

Forest Vegetation Description	Average Diameter (Breast Height)	Average Canopy Cover	Carbon Rating (metric tons CO₂e/acre)
Brush	0"	NA	0
Regeneration	3"	NA	0.5
Pole-sized trees	6" - 12"	< 33%	2
Pole-sized trees	6" - 12"	33% - 66%	4
Pole-sized trees	6" - 12"	>66%	6
Small Sawlogs	12" - 20"	< 33%	4
Small Sawlogs	12" - 20"	33% - 66%	8
Small Sawlogs	12" - 20"	>66%	12
Large Sawlogs	20" - 36"	< 33%	8
Large Sawlogs	20" - 36"	33% - 66%	16
Large Sawlogs	20" - 36"	>66%	24
Very Large Trees	>36"	< 33%	16
Very Large Trees	>36"	33% - 66%	32
Very Large Trees	>36"	>66%	48

- (4) Determine the high stocking reference (HSR) for the project area. The high stocking reference is defined as 80 percent of the highest value for above-ground standing live tree carbon stocks per acre within the project area during the preceding 10-year period;
 - (A) To determine the high stocking reference, the Offset Project Operator or Authorized Project Designee must document changes in the project area's above-ground standing live tree carbon stocks over the preceding 10 years; and
 - (B) Figure 5.3 presents a graphical portrayal of a high stocking reference determination;

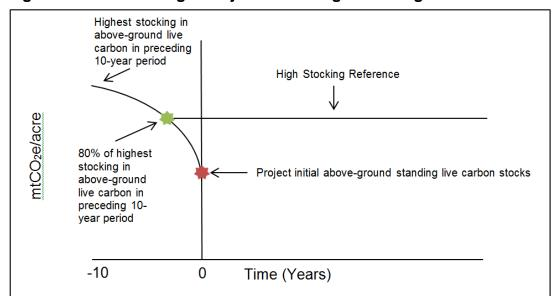


Figure 5.3. Determining a Project Area's High Stocking Reference

- (e) Model the onsite carbon stocks, keeping the carbon pools listed in subchapter 5.2.1(a) distinct, through a series of growth and harvesting scenarios over 100 years beginning with the initial carbon stocks at the time of offset project commencement. Modeling must follow the requirements and methods in appendix B, and reflect a financially feasible scenario that includes all legal constraints.
 - (1) All legal constraints that could affect baseline growth and harvesting scenarios must be incorporated into the modeled baseline. Legal constraints include all laws, regulations, and legally-binding commitments

applicable to the project area at the time of offset project commencement that could affect standing live tree carbon stocks. Legal constraints include:

- (A) Federal, state, or local government regulations that are required and might reasonably be anticipated to influence carbon stocking over time including, but not limited to:
 - Zones with harvest restrictions (e.g., buffers, streamside protection zones, wildlife protection zones);
 - 2. Harvest adjacency restrictions; and
 - 3. Minimum stocking standards;
- (B) Forest practice rules, or applicable Best Management Practices established by federal, state, or local government that relate to forest management;
- (C) Other legally binding requirements affecting carbon stocks including, but not limited to, covenants, conditions and restrictions, and other title restrictions in place prior to or at the time of project initiation, including pre-existing conservation easements, Habitat Conservation Plans, Safe Harbor Agreements, and deed restrictions, excepting an encumbrance that was put in place and/or recorded less than or equal to one year prior to the offset project commencement date, as defined in subchapter 3.6;
 - Voluntary agreements that can be rescinded, such as rental contracts and forest certifications, are not legal constraints;
 - Habitat Conservation Plans (HCPs) and Safe Harbor Agreements (SHAs) that are in place more than one year prior to the offset project commencement date must be modeled as legal constraints; and
 - HCPs and SHAs that are approved after the date one year prior to the offset project commencement date are not considered legal constraints for the purpose of baseline modeling and do not need to be incorporated into baseline modeling; and
- (D) For forest projects located in California, the baseline must be modeled to reflect all silvicultural treatments associated with any submitted,

active, or approved timber harvest plans (THPs) at the time of offset project commencement that would affect harvesting and management within the project area during the project life.

- All legally enforceable silvicultural and operational provisions of a THP – including those operational provisions designed to meet California Forest Practice Rules requirements for achieving Maximum Sustained Production of High Quality Wood Products [14 CCR 913.11 (933.11, 953.11)] – are considered legal constraints and must be reflected in baseline modeling for as long as the THP will remain active;
- 2. For portions of the project area not subject to THPs (or over time periods for which THPs will not be active), baseline carbon stocks must be modeled by taking into account any applicable requirements of the California Forest Practice Rules and all other applicable laws, regulations, and legally binding commitments that could affect onsite carbon stocks; and
- If the California Department of Forestry and Fire Protection (Cal FIRE) has assisted in identifying minimum carbon stocking levels that would be effectively required under California Forest Practice Rules, they must be modeled into the baseline.
- (2) All financial constraints that could affect baseline growth and harvesting scenarios must be incorporated into the modeled baseline. It must be demonstrated that the growth and harvesting regime assumed for the baseline is financially feasible through one of the following means:
 - (A) Conducting a financial analysis of the anticipated growth and harvesting regime that captures all relevant costs and returns, taking into consideration all legal, physical, and biological constraints. Cost and revenue variables in the financial analysis may be based on regional norms or on documented costs and returns for the project area or other properties in the forest project's assessment area; or
 - (B) Providing evidence that activities similar to the proposed baseline growth and harvesting regime have taken place within the past 15

years on other properties within the forest project's assessment area not owned by the forest owner(s) or its affiliates unless the forest owner and/or its affiliates own 50% or more of the land within the assessment area. If the majority ownership within the assessment area is owned by the forest owner and/or its affiliates, then evidence of activities similar to the proposed baseline growth and harvest regime may include land outside the project area and within the assessment area that is owned by the forest owner(s) and/or its affiliates and at least one other comparable site not owned by the forest owner(s). The evidence must demonstrate that harvesting activities have taken place on at least three other comparable sites with:

- Slopes, as measured by percent slope, that do not exceed slopes in the project area by more than 10 percent;
- 2. An equivalent zoning class to the project area; and
- Comparable species composition to the project area (i.e., within 20 percent of project species composition based on trees per acre).
- (f) For each carbon pools listed in subchapter 5.2.1(a), average the periodic modeled outputs to achieve a 100-year average annual value (CO₂e/acre) for each modeled carbon pool.
 - (1) The averaged model results for above-ground standing live tree carbon stocks (CO₂e/acre) must not fall below the MBL. If it does fall below the MBL, the silvicultural activities must be modified so that the averaged model results for above-ground standing live tree carbon stocks are equal to or above the MBL.
 - (2) Figure 5.4 shows a graphical example of the ICS, CP and the 100-year modeled above-ground standing live tree carbon stocks when ICS is above CP. Figure 5.5 shows the same graphical example with the addition of the MBL and averaged 100-year modeled above-ground standing live tree carbon stocks.

Figure 5.4. Graphical Example of Initial Above-Ground Standing Live Tree Carbon Stocks (ICS), Common Practice (CP), and Modeled Above-Ground Standing Live Tree Carbon Stocks Where ICS > CP

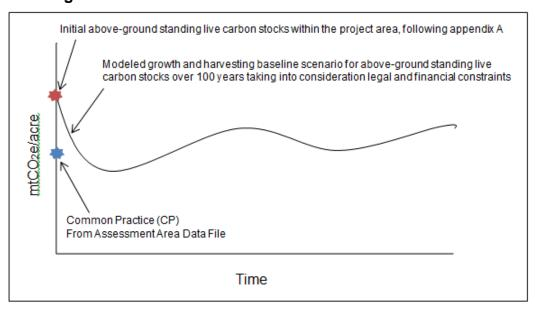
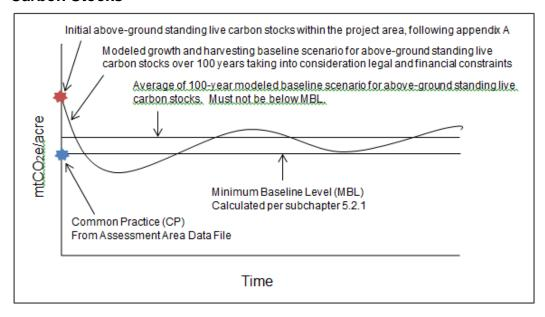


Figure 5.5. Graphical Example with Addition of the Minimum Baseline Level (MBL) and Averaged 100-year Modeled Above-Ground Standing Live Tree Carbon Stocks



(g) Sum the above-ground standing live tree carbon stocks baseline and the baseline for all other onsite carbon stocks (below-ground standing live tree carbon, above-ground standing dead tree carbon, below-ground standing dead tree carbon, and soil if soil is an included carbon pool per table 4.2) to produce a final baseline for all onsite carbon pools (see figure 5.6).




Figure 5.6. Final Baseline Incorporating All Required Onsite Carbon Pools

- (h) The baseline model for a forest project under this version of the protocol is valid for the duration of the project life following a successful initial verification where the offset project receives a positive verification statement with the following exceptions:
 - (1) If correctable errors to the baseline are detected in subsequent verifications, the baseline must be adjusted prior to a verification statement being issued. The corrected baseline would then supersede the originally verified baseline for the purpose of determining GHG emission reductions and GHG removal enhancements going forward.
 - (A) Previously issues ARB offset credits will be subject to the invalidation provisions in section 95985 of the Regulation.
 - (B) In no case will additional ARB offset credit be issued.
 - (2) If a forest project seeks renewal of its crediting period, the Offset Project Operator or Authorized Project Designee must conform to the most recent version of the Compliance Offset Protocol. Any changes in the baseline that result from the use of the most recent version of the Compliance Offset Protocol that affect GHG emission reductions or removal enhancements from the previous crediting period are not subject to invalidation or additional crediting.

5.2.2. Estimating Baseline Onsite Carbon Stocks – Public Land

The Offset Project Operator or Authorized Project Designee for an improved forest management project on lands owned or controlled by public agencies must estimate baseline onsite carbon stocks according to the following methodology:

- (a) Inventory the carbon stocks in each of the forest project's required carbon pools (identified in table 4.2), following the requirements in appendix A;
- (b) Project future changes to carbon stocks within the project area by:
 - (1) Extrapolating from historical trends per the following:
 - (A) For project areas that have a ten-year history of declining carbon stocks, the baseline must be defined by the average of the carbon stocks over the past ten years and considered static for the project life (i.e., the same level of carbon stocks is assumed in every year); or
 - (B) For project areas that demonstrate an increasing inventory of carbon stocks over the past ten years, the growth trajectory of the baseline must continue until the forest (under the baseline stocks) achieves a stand composition consistent with comparable forested areas that have been relatively free of harvest over the past 60 years; and
 - (2) Modeling current public policy in the baseline onsite carbon stocks over 100-years following the requirements and methods in appendix B incorporating constraints imposed by all applicable statutes, regulations, policies, plans and activity-based funding;
- (c) The method that results in the highest estimated carbon stock levels must be used to determine the baseline:
- (d) Average the results over the 100-year timeframe so that the baseline is expressed as a single (average) annual value; and
- (e) The baseline for a forest project under this version of the protocol is valid for the duration of the project life following a successful initial verification where the offset project receives a positive verification statement.
 - (1) If correctable errors to the baseline are detected in subsequent verifications, the baseline must be adjusted prior to a verification statement being issued. The corrected baseline would then supersede the originally verified baseline

- for the purpose of determining GHG emission reductions and GHG removal enhancements going forward.
- (A) Previously issues ARB offset credits will be subject to the invalidation provisions in section 95985 of the Regulation.
- (B) In no case will additional ARB offset credit be issued.
- (2) If a forest project seeks renewal of its crediting period, the Offset Project Operator or Authorized Project Designee must conform to the most recent version of the Compliance Offset Protocol. Any changes in the baseline that result from the use of the most recent version of the Compliance Offset Protocol that affect GHG emission reductions or removal enhancements from the previous crediting period are not subject to invalidation or additional crediting.

5.2.3. Estimating Baseline Carbon in Harvested Wood Products

The Offset Project Operator or Authorized Project Designee for an improved forest management project must:

- (a) In conjunction with modeling baseline onsite carbon stocks described in subchapter 5.2.1 for projects on private land or subchapter 5.2.2 for projects on public land:
 - (1) Forecast the harvesting of trees from within the project area that would have occurred in the baseline, following the requirements of appendix B;
 - (2) Derive the amount of carbon in standing live and standing dead trees (whole tree including belowground biomass and bark) from the growth and harvesting model, which would have been harvested in each reporting period of the 100 year baseline for the purpose of producing wood products; trees of noncommercial sizes and species are excluded; and
 - (3) Calculate the average annual amount of carbon that would have been harvested in the baseline (BC_{hv,n} for use in equations 5.10, C.8, and C.17).
- (b) On an annual basis, determine the amount of carbon in standing live and standing dead trees (bole only, excluding bark) that would have been harvested during the reporting period for the purpose of producing wood products and would have remained stored in wood products over 100 years, following the

requirements and methods in appendix C; trees of noncommercial sizes and species are excluded.

5.2.4. Determining Actual Onsite Carbon Stocks

Each reporting period the Offset Project Operator or Authorized Project Designee for an improved forest management project must determine the forest project's actual onsite carbon stocks by updating the project area's forest carbon inventory according to the following methodology:

- (a) Incorporate any new forest inventory data obtained during the previous reporting period into the inventory estimate. Any plots sampled during the previous reporting period must be incorporated into the inventory estimate;
- (b) Use an approved model to "grow" (project forward) prior-year data from existing forest inventory plots to the current reporting year, per the requirements of appendix B;
- (c) Update the forest inventory estimate for harvests and/or disturbances that have occurred during the previous reporting period; and
- (d) Apply an appropriate confidence deduction for the inventory based on its statistical uncertainty, following the requirements and methods in appendix A.

5.2.5. Determining Actual Carbon in Harvested Wood Products

Each reporting period the Offset Project Operator or Authorized Project Designee for an improved forest management project must determine the forest project's actual carbon in harvested wood products according to the following methodology:

- (a) Based on harvest volumes determined in subchapter 5.2.4 and using the same volume and biomass equations used to calculate biomass in live trees and estimate baseline onsite carbon stocks, determine the actual amount of carbon in standing live and standing dead trees (whole tree including belowground biomass and bark) harvested from within the project area during the reporting period for the purpose of producing wood products; trees of noncommercial sizes and species are excluded (AC_{hv,n} for use in equations 5.10, C.8, and C.17).
- (b) Determine the amount of carbon in standing live and standing dead trees (bole only, excluding bark) that is harvested during the reporting period for the purpose of producing wood products and will remain stored in wood products over 100

years, following the requirements and methods in appendix C; noncommercial sizes and species are excluded.

5.2.6. Calculating Secondary Effects

Each reporting period the Offset Project Operator or Authorized Project Designee for an improved forest management project must quantify the secondary effects associated with the project.

- (a) Secondary effects will almost always be negative (i.e., they will reflect an increase in GHG emissions caused by the offset project). For improved forest management projects, significant secondary effects can occur if a project reduces harvesting in the project area, resulting in an increase in harvesting on other properties.
- (b) Secondary effects must be quantified using equation 5.10.

Equation 5.10. Secondary Effects Emissions

If
$$\sum_{n=1}^{y} (AC_{hv,n} - BC_{hv,n}) \ge 0$$
, then $SE_{y} = 0$

If
$$\sum_{n=1}^{y} (AC_{hv,n} - BC_{hv,n}) < 0$$
, then $SE_y = (AC_{hv,y} - BC_{hv,y}) \times 0.20$

Where.

 SE_v = Estimated annual secondary effects (MT CO_2e)

y = The reporting period

 $AC_{hv,n}$ = Actual amount of carbon in standing live and standing dead trees (whole tree

including belowground biomass and bark) harvested by reporting period y as

determined in subchapter 5.2.5 (MT CO₂e)

 $BC_{hv,n}$ = Estimated average baseline amount of carbon in standing live and standing

dead trees (whole tree including belowground biomass and bark) that would have been harvested by reporting period y as determined in subchapter 5.2.3

(MT CO₂e)

5.3. Avoided Conversion Projects

5.3.1. Estimating Baseline Onsite Carbon Stocks

The baseline for avoided conversion projects is a projection of onsite forest carbon stock losses that would have occurred over time due to the conversion of the project area to a non-forest land use. The Offset Project Operator or Authorized Project

Designee for an avoided conversion project must estimate baseline onsite carbon stocks according to the following methodology:

- (a) Characterize the baseline. The project baseline must be characterized by:
 - (1) Clearly specifying an alternative highest-value land use for the project area, as identified by an appraisal (required in subchapter 3.4.2); and
 - (2) Estimating the rate of conversion and removal of onsite carbon stocks, taking into consideration any laws, statutes, regulations, or other legal mandates that affect land use conversion or removal of onsite carbon stocks. The rate of conversion and removal of onsite carbon stocks must be estimated by either:
 - (A) Referencing planning documentation for the project area (e.g., construction documents or plans) that specifies the timeframe of the conversion and intended removal of forest cover on the project area; or
 - (B) In the absence of specific documentation, identifying default total conversion impact and annual conversion values from table 5.3.

Table 5.3. Default Avoided Conversion Values

Type of Conversion	Total Conversion Impact	Annual Conversion	
Identified in Appraisal	This is the assumed total effect over time of the conversion activity. (The total conversion impact is amortized over a 10-year period to determine the annual conversion in the next column.)	This is the assumed annual conversion activity. The percentages below are multiplied by the initial onsite carbon stocks for the project on an annual basis for the first 10 years of the project.	
Residential	Estimate using the following formula: TC = min(100, (P*3 / PA)*100)	Estimate using the following formula: AC = TC / 10	
	Where: TC = % total conversion (TC cannot exceed 100%) PA = the project area (acres) identified in the appraisal P = the number of unique parcels that would be formed on the project area as identified in the appraisal *Each parcel is assumed to deforest 3 acres of forest vegetation.	Where: AC = % annualized conversion TC = % total conversion	
Mining and agricultural conversion, including pasture or crops	90%	9.0%	
Recreation	80%	8.0%	
Commercial and Industrial buildings	95%	9.5%	

- (b) Model changes in onsite carbon stocks over 100 years, reflecting the rate of conversion estimated in subchapter 5.3.1(a)(2). The simulation must model changes in onsite carbon stocks for all required carbon pools identified in table 4.3.
 - (1) The baseline model must apply the identified rate of conversion over 100years to estimate changes in onsite carbon stocks, beginning with the project area's initial onsite carbon stocks at the time of offset project commencement determined following the requirements in appendix A; and.
 - (2) If the projected conversion rate does not result in a complete removal of onsite forest carbon stocks, the baseline projection must account for any residual forest carbon value as a steady condition for the balance of a 100year projection.
- (c) Discount for the uncertainty of conversion probability.
 - (1) If quantified GHG emission reductions and GHG removal enhancements are zero or negative for the reporting period, no discount is applied.
 - (2) If quantified GHG emission reductions and GHG removal enhancements are positive for the reporting period, compare the fair market value of the anticipated alternative land use for the project area (as determined by the appraisal required in subchapter 3.4.2) to the value of the current forested land use. If the fair market value of the anticipated alternative land use for the project area is not more than 80 percent greater than the value of the current forested land use, then a discount must be applied each reporting period to the offset project's quantified GHG emission reductions and GHG removal enhancements. The cost of conversion to alternative land use should not be added to the appraisal value for the purpose of assessing the Discount for Uncertainty of Conversion Probability.
 - (A) Use equation 5.11 to determine the avoided conversion discount factor.
 - (B) After the initial verification, the uncertainty discount does not change.

Equation 5.11. Avoided Conversion Discount Factor

Evaluate: $(\triangle AC_{onsite} - \triangle BC_{onsite}) + (AC_{wp,v} - BC_{wp,v}) * 0.80 + SE_v$

Where,

 $\triangle AC_{onsite}$ = The change in actual onsite carbon since the last reporting period (MT CO₂e)

 ΔBC_{onsite} = The change in baseline onsite carbon since the last reporting period (MT

CO₂e)

AC_{wp,y} = Actual carbon in wood products produced in reporting period y that is projected to remain stored for at least 100 years (i.e., WP_{total, y} derived for actual harvest volumes following the requirements and methods in appendix C) (MT CO₂e)

 $BC_{wp,y}$ = Averaged annual baseline carbon in wood products that would have remained stored for at least 100 years (i.e., WP_{total, y} derived for baseline harvest volumes following the requirements and methods in appendix C) (MT CO₂e)

Market responses to changes in wood product production. The general assumption in this protocol is that for every ton of reduced harvesting caused by a forest project, the market will compensate with an increase in harvesting of 0.2 tons on other lands.

 SE_y = Secondary effect GHG emissions caused by the project activity in reporting period y (MT CO_2e)

y =Reporting period

With:

 $\Delta AC_{onsite} = (AC_{onsite, y})(1 - CD_y) - (AC_{onsite, y-1})(1 - CD_{y-1})$

Where.

 $AC_{onsite,y}$ = Actual onsite carbon as inventoried for reporting period y (MT CO₂e)

 $AC_{onsite,y-1}$ = Actual onsite carbon as inventoried for reporting period y-1 (MT CO₂e) If y is the first reporting period of the offset project, the value for $AC_{onsite,y-1}$ will be zero.

CD_y = Appropriate confidence deduction for reporting period y, as determined in appendix A (%)

CD_{y-1} = Appropriate confidence deduction for reporting period y-1, as determined in appendix A (%)

And:

 $\Delta BC_{onsite} = BC_{onsite.v-1}$

Where,

 $BC_{onsite.v}$ = Baseline onsite carbon as estimated for reporting period y (MT CO_2e)

BC_{onsite,y-1} = Baseline onsite carbon as estimated for reporting period y-1 (MT CO₂e) If y is the first reporting period of the offset project, the value for BC_{onsite,y-1} will be zero.

If result < 0, then ACD = 0 If result > 0, then evaluate:

(VA/VP)-1

```
    Where,
    ACD = The avoided conversion project discount factor
    VA = The appraised fair market value of the anticipated alternative land use for the project area
    VP = The appraised fair market value of the current forested land use for the project area
    If result ≤ 0.4, then ACD = 1
    If 0.4 < result < 0.8, then ACD = [0.80 - ((VA / VP) - 1)] x 2.5</li>
    If result ≥ 0.8, then ACD = 0
```

- (d) The baseline for a forest project under this version of the protocol is valid for the duration of the project life following a successful initial verification where the offset project receives a positive verification statement.
 - (1) If correctable errors to the baseline are detected in subsequent verifications, the baseline must be adjusted prior to a verification statement being issued. The corrected baseline would then supersede the originally verified baseline for the purpose of determining GHG emission reductions and GHG removal enhancements going forward.
 - (A) Previously issues ARB offset credits will be subject to the invalidation provisions in section 95985 of the Regulation.
 - (B) In no case will additional ARB offset credit be issued.
 - (2) If a forest project seeks renewal of its crediting period, the Offset Project Operator or Authorized Project Designee must conform to the most recent version of the Compliance Offset Protocol. Any changes in the baseline that result from the use of the most recent version of the Compliance Offset Protocol that affect GHG emission reductions or removal enhancements from the previous crediting period are not subject to invalidation or additional crediting.

5.3.2. Estimating Baseline Carbon in Harvested Wood Products

Harvesting is assumed to occur in the baseline over time as the project area is converted to another land use. The Offset Project Operator or Authorized Project Designee for an avoided conversion project must:

(a) In conjunction with modeling baseline onsite carbon stocks described in subchapter 5.3.1:

- (1) Forecast the harvesting of trees from within the project area that would have occurred in the baseline, consistent with the rate of reduction in baseline standing live and standing dead carbon stocks and following the requirements of appendix B;
- (2) Derive the amount of carbon in standing live trees and standing dead trees (whole trees including belowground biomass and bark) from the growth and harvesting model which would have been harvested in each reporting period of the 100 year baseline, for the purpose of producing wood products; trees of noncommercial sizes and species are excluded; and
- (3) Calculate the average annual amount of carbon that would have been harvested in the baseline (BC_{hv,n} in equations C.8 and C.16).
- (b) On an annual basis, to determine the amount of carbon in standing live and standing dead trees (bole only, excluding bark) that would have been harvested during the reporting period for the purpose of producing wood products and would have remained stored in wood products over 100 years, following the requirements and methods in appendix C; trees of noncommercial sizes and species are excluded.

5.3.3. Determining Actual Onsite Carbon Stocks

Each reporting period the Offset Project Operator or Authorized Project Designee for an avoided conversion project must determine the forest project's actual onsite carbon stocks by updating the project area's forest carbon inventory according to the following methodology:

- (a) Incorporate any new forest inventory data obtained during the previous reporting period into the inventory estimate. Any plots sampled during the previous reporting period must be incorporated into the inventory estimate;
- (b) Use an approved model to "grow" (project forward) prior-year data from existing forest inventory plots to the current reporting year, per the requirements of appendix B;
- (c) Update the forest inventory estimate for harvests and/or disturbances that have occurred during the previous reporting period; and

(d) Apply an appropriate confidence deduction for the inventory based on its statistical uncertainty, following the requirements and methods in appendix A.

5.3.4. Determining Actual Carbon in Harvested Wood Products

Each reporting period the Offset Project Operator or Authorized Project Designee for an avoided conversion forest management project must determine the forest project's actual carbon in harvested wood products according to the following methodology:

- (a) Based on harvest volumes determined in subchapter 5.3.3 and using the same volume and biomass equations used to calculate biomass in live trees and estimate baseline onsite carbon stocks, determine the actual amount of carbon in standing live and standing dead trees (whole tree including belowground biomass and bark) harvested from within the project area during the reporting period for the purpose of producing wood products; trees of noncommercial sizes and species are excluded (AC_{bv.n} for use in equations C.8, and C.17); and
- (b) Determine the amount of carbon in standing live and standing dead trees (bole only, excluding bark) that is harvested during the reporting period for the purpose of producing wood products and will remain stored in wood products over 100 years, following the requirements and methods in appendix C; noncommercial sizes and species are excluded.

5.3.5. Calculating Secondary Effects

Each reporting period the Offset Project Operator or Authorized Project Designee for an avoided conversion project must quantify the secondary effects associated with the project.

- (a) Secondary effects will always be negative (i.e., they will reflect an increase in GHG emissions caused by the offset project) or zero. For avoided conversion projects, significant secondary effects can arise if the type of land use conversion that would have happened on the project area is shifted to other forest land.
- (b) Secondary effects must be quantified using equation 5.12.

Equation 5.12. Secondary Effects Emissions

 $SE_v = MIN[(-0.036 \times (\Delta AC_{onsite} - \Delta BC_{onsite}), 0]$

Where,

 SE_y = Secondary Effect GHG emissions caused by the project activity in reporting

period y (MT CO₂e)

y = Reporting period

MIN = The lowest value in the set of values being evaluated

-0.036 = Conversion displacement risk value

 ΔAC_{onsite} = Annual difference in actual onsite carbon as defined in equation 5.1 (MT

CO₂e)

 ΔBC_{onsite} = Annual difference in baseline onsite carbon as defined in equation 5.1 (MT

CO₂e)

Chapter 6. Monitoring – Quantification Methodology

The Offset Project Operator or Authorized Project Designee must conduct monitoring activities in accordance with the Regulation and this protocol.

- (a) Monitoring is required for a period of 100 years following the final issuance of any ARB offset credits to an offset project.
- (b) For forest projects, monitoring activities consist primarily of annually updating a project's forest carbon inventory. This complete inventory must be maintained and updated throughout the project life.
- (c) At time of offset project listing, the Offset Project Operator or Authorized Project Designee for an improved forest management or avoided conversion project must submit a forest carbon inventory methodology for each of the included carbon pools, following the requirements of appendix A, and a modeling plan, following the requirements of appendix B, detailing the specific methods that will be used to update the project's forest carbon inventory on an annual basis. The Offset Project Operator or Authorized Project Designee for a reforestation project may defer submission of these items until the submission of the Offset Project Data Report that will undergo the second site-visit verification.
- (d) The forest carbon inventory methodology and modeling plan must adhere to the requirements and methods in appendices A and B, which establish the equations and models for computing biomass and the limits to which computer models can be used in the inventory update process.

- (e) Specific methods used to update the forest inventory must follow the inventory methodologies approved at the time the project is initially verified. Modifications to inventory methodologies must achieve an equal or greater accuracy relative to the original sampling design and be approved in advance by a third-party verification body and by ARB, and documented in the change log.
- (f) Annual onsite carbon stock estimates are computed from inventory data.
 Inventory data must be updated annually by:
 - Incorporating any new forest inventory data obtained during the previous reporting period;
 - (2) Modeling growth in sample plots using approved growth models and stand table projection methods (see appendix B regarding growth models and stand table projections); and
 - (3) Updating the forest inventory data for harvests and/or disturbances that have occurred during the previous reporting period.
- (g) The Offset Project Operator or Authorized Project Designee is required to keep all documentation and information outlined in the Regulation and this protocol. Record retention requirements are set forth in section 95976 of the Regulation.

Chapter 7. Reporting

In addition to the offset project requirements set forth in sections 95975 and 95976 of the Regulation, forest offset projects must adhere to the project listing and reporting requirements below.

7.1. Listing Requirements

- (a) Listing information must be submitted by the Offset Project Operator or Authorized Project Designee no later than the date on which the Offset Project Operator or Authorized Project Designee submits the first Offset Project Data Report.
- (b) The listing information must be submitted by the Offset Project Operator or Authorized Project Designee again as part of the initial Offset Project Data Report and is subject to verification at the initial and all subsequent offset project verifications.

- (c) Reforestation projects as qualified in subchapter 5.1.1(b)(2) can defer the items that are marked with an asterisk until submission of the Offset Project Data Report that will undergo the second site-visit verification.
- (d) All listing information that reference carbon stocks must be submitted with the oversight of a Professional Forester.
- (e) In order to for a for a U.S. forest compliance offset project to be listed, the Offset Project Operator or Authorized Project Designee must submit the information required by section 95975 of the Regulation in addition to the following information on the basis of activity type:

7.1.1. All Forest Offset Projects

- (a) All forest projects must provide:
 - (1) Offset project name;
 - (2) Offset project type (reforestation, improved forest management, or avoided conversion);
 - (3) Contact information, including name, phone number, mailing address, physical address (if different from mailing address) and email address for:
 - (A) Offset Project Operator;
 - (B) Authorized Project Designee (if applicable);
 - (C) The person submitting the information; and
 - (D) Any technical consultants;
 - (4) CITSS ID number for the:
 - (A) Offset Project Operator; and
 - (B) Authorized Project Designee (if applicable);
 - (5) Date of form completion;
 - (6) Indicate whether the Offset Project Operator is the owner in fee for the project area;
 - (A) If yes, provide documentation (e.g., deed of trust, title report) showing the Offset Project Operator's ownership interest in the property and its interest in the trees and standing timber on the property;

- (B) If no, explain how the entity identified as the Offset Project Operator has the legal authority to implement the offset project and provide documentation supporting the explanation;
- (7) Description of forestland and resource ownership for the real property within the project area;
- (8) Name and mailing address of all forest owners including in fee as well as third parties with existing property interests within the project area that may have an effect on the trees and standing timber located in the project area (e.g., mineral rights, timber rights, easements, rights of way, leases, etc.);
- (9) Name and mailing address of other parties with a material interest in the real property involved in the forest project;
- (10) Physical address of the project site (if available);
- (11) Indicate if the offset project occurs on public or private lands, and further specify if the offset project occurs on any of the following categories of land:
 - (A) Land that is owned by, or subject to an ownership or possessory interest of a Tribe;
 - (B) Land that is "Indian lands" of a Tribe, as defined by 25 U.S.C. §81(a)(1); or
 - (C) Land that is owned by any person, entity, or Tribe, within the external borders of such Indian lands;
- (12) If the project is located on one of the above categories of land, a description and copies of documentation demonstrating that the land is owned by (or subject to an ownership or possessory interest of) a tribe or private entities;
- (13) If the forest project is located on public land, describe the approval process and public vetting processes necessary to evaluate management and policy decisions concerning the offset project that has or will take place in order to obtain approval of the offset project's management activities and baseline;
- (14) Identify the assessment area(s) in which the project area is located including:
 - (A) How many acres of project lands fall within each assessment area; and
 - (B) The total project area acreage;

- (15) Descriptions and a georeferenced GIS shapefile of the project area boundary, of adequate resolution to clearly identify the following features:
 - (A) Governing jurisdictions, and latitude/longitude coordinates;
 - (B) Public and private roads, distinguished separately (map only);
 - (C) Towns (map only);
 - (D) Major watercourses (4th order or greater), water bodies, and watershed description (map only);
 - (E) Topography (map only);
 - (F) Townships, ranges, and sections or latitude and longitude (map only);
 - (G) Existing land cover and land use (description with optional map);
 - (H) Forest vegetation types (description with optional map);
 - (I) Site classes (description with optional map);
 - (J) Land pressures and climate zone/classification (description with optional map); and
 - (K) Historical land uses, current zoning, and projected land use within project area and surrounding areas (description with optional map);
- (16) Offset project commencement date and specification of the action(s) that identify the offset project commencement date. Explain and justify the commencement date:
- (17) Initial reporting period start and end dates;
- (18) Description of the management activities that will lead to increased carbon stocks in the project area, compared to the baseline;
- (19) Description of the forest conditions within the project area, including:
 - (A) Species (tree) composition;
 - (B) Age class distribution; and
 - (C) Management history;
- (20) Indicate whether the project will employ a qualified conservation easement.

 If yes:
 - (A) Include the date the qualified conservation easement was or will be recorded;
 - (B) Include the terms that affect forest management within the easement;

- (C) Indicate whether the project is located in a state that requires thirdparty beneficiaries to sign the qualified conservation easement; and
- (D) Provide a copy of the qualified conservation easement to ARB;
- (21) Declaration that the offset project does not employ broadcast fertilization;
- (22) If regeneration or commercial harvesting is either planned or ongoing within the project area, indicate which option(s) the forest owner(s) and its affiliates will employ to demonstrate sustainable harvesting practices on all forest landholdings (refer to subchapter 3.1(a)(2));
- (23) Description of how the offset project meets (or will meet) the natural forest management criteria (refer to table 3.1);
- (24) *Description of the inventory methodology for each of the carbon pools included in the offset project boundary;
- (25) Matrix documenting any and all legal constraints affecting forest management activities in the project area. Matrix must include:
 - (A) A description of each constraint;
 - (B) The geographic location for each constraint and the local, state, or federal agency associated with each constraint;
 - (C) A narrative that describes the effect of the constraint on forest management, including disclosure of assumptions used for canopy retention and/or habitat conditions and identification of any required temporal conditions (e.g., 10% of inventory maintained as spotted owl habitat by 2030); and
 - *A description of the modeling techniques used to simulate the effects of the constraint;
- (26) *A general description of the modeling plan, identifying the ARB approved growth model to be used for the project;
- (27) *Summary of the inventory of carbon stocks for each carbon pool;
- (28) *Qualitative description and estimate of the forest project's baseline onsite carbon stocks;
- (29) *Baseline onsite carbon stocks portrayed in a graph depicting time (100 years) in the x-axis and metric tons CO₂e in the y-axis. The graph must be

supported with written characterizations that explain any annual changes in baseline carbon stocks over time. The graph must include:

- (A) The project's baseline;
- (B) The project's common practice value (IFM projects only);
- (C) The project's minimum baseline level (IFM projects only); and
- (D) The project's initial above-ground standing live tree carbon stocks;
- (30) *An estimate of carbon that will be stored long-term in harvested wood products in the baseline;
- (31) *Calculation of the offset project's reversal risk rating;
- (32) Declaration that the project is not being implemented and conducted as the result of any law, statute, regulation, court order, or other legally binding mandate? If yes, explain;
- (33) Disclose if any GHG emission reductions associated with land within the project area have ever been:
 - (A) Listed or registered by another registry or program for the purpose of greenhouse gas mitigation or reduction goals, whether in a voluntary or regulatory context;
 - (B) Credited or claimed by another registry or program for the purpose of greenhouse gas mitigation or reduction goals, whether in a voluntary or regulatory context;
 - (C) Sold to a third party prior to listing;
 - (D) If yes to any of the above, identify the registry or program, reporting period(s), number of credits issued, vintage(s) of credits, and verification bodies that have performed verification services; and
- (34) State whether the project is transitioning to the Compliance Offset Protocol U.S. Forest Projects, after previously being listed as an early action offset project.

7.1.2. Reforestation Projects

- (a) In addition to the requirements of 7.1.1, reforestation projects must provide:
 - (1) Explanation of how the project area, at the time of offset project commencement, meets the eligibility requirements of: a) less than 10

- percent tree canopy cover for a minimum of 10 years; or b) subject to a significant disturbance that has resulted in the loss of at least 20 percent of the area's standing above-ground live biomass. The explanation must include why the forest had been reduced to less than 10 percent tree canopy cover or a description of the disturbance if a significant disturbance occurred:
- (2) For a reforestation project that occurs on land that has undergone a recent significant disturbance, indicate the eligibility scenario pertaining to the project site as identified in appendix E or a provide a description of how the forest project occurs on a type of land for which the forest owner(s) has not historically engaged in or allowed timber harvesting; and
- (3) Qualitative characterization of baseline conditions, including an assessment of the likely vegetative conditions and activities that would have occurred in the absence of the project, taking into consideration any laws, statutes, regulations, or other legal mandates that would require reforestation on the project area. The qualitative characterization must include an assessment of the commercial value of trees within the project area over the next 30 years.

7.1.3. Improved Forest Management Projects on Private Lands

- (a) In addition to the requirements of 7.1.1, improved forest management projects on private lands must provide:
 - Documentation demonstrating that the project area has greater than 10 percent tree canopy cover;
 - (2) A determination of how the forest project's initial above-ground standing live tree carbon stocks compare to common practice, as required in subchapter 5.2.1;
 - (3) If the forest project's initial above-ground standing live tree carbon stocks are below common practice, a determination of the "high stocking reference" for the project area. To determine the high stocking reference, changes in the project area's live-tree carbon stocks over the preceding 10 years must be documented;

- (A) Include an affidavit testifying that the inventory depicted over the past10 years is reasonably accurate; and
- (B) Include a summary of volume harvested over the past 10 years;
- (4) A description of how the growth and harvesting regime assumed for the baseline is financially feasible following the requirements of subchapter 5.2.1; and
- (5) Identification of the following factors associated with development of the project's baseline:
 - (A) Weighted common practice value associated with the project area;
 - (B) Minimum baseline level (MBL) for the project area; and
 - (C) If initial above-ground standing live tree carbon stocks are below common practice, the weighted average above-ground standing live tree carbon stocks per acre for all forest owner(s) (and affiliate) landholdings within the same logical management unit as the project area (WCS), calculated per subchapter 5.2.1. Indicate whether WCS was calculated using inventory data a stratified vegetation-type analysis.

7.1.4. Improved Forest Management Projects on Public Lands

- (a) In addition to the requirements of 7.1.1, improved forest management projects on public lands must provide:
 - Documentation demonstrating that the project area has greater than 10 percent tree canopy cover;
 - (2) Projection of future changes to project area forest carbon stocks in the project area by extrapolating from historical trends and anticipating how current public policy will affect onsite carbon stocks per the requirements of subchapter 5.2.2; and
 - (3) Documentation of current public policy, land use plans, and activity-based funding applicable to the project area. Documentation must include:
 - (A) A description of each policy item;
 - (B) A geographic location for each policy item and the local, state or federal agency associated with each policy item;

- (C) A narrative that describes the effect of the policy item on forest management, including disclosure of assumptions used for canopy retention and/or habitat conditions and identification of any required temporal conditions (e.g., 10% of inventory maintained as spotted owl habitat by 2030); and
- (D) A description of the modeling techniques used to simulate the effects of the policy item.

7.1.5. Avoided Conversion Projects

- (a) In addition to the requirements of 7.1.1, avoided conversion projects must provide:
 - Documentation demonstrating the planned or completed dedicating of the land in the project area to continuous forest cover through a qualified conservation easement or transfer to public ownership;
 - (2) Documentation demonstrating that the type of anticipated land use conversion is legally permissible per the requirements of subchapter 3.4.1;
 - (3) A description of how the project area was determined, following the requirements in subchapter 2.3;
 - (4) A full copy of the appraisal that was prepared for the project area per the requirements of subchapter 3.4.2;
 - (5) A description of the highest value alternative land use identified in the appraisal;
 - (6) An estimate the rate of conversion and removal of onsite carbon stocks per the requirements in subchapter 5.3.1;
 - (7) A comparison of the fair market value of the anticipated alternative land use for the project area with the value of the current forested land use, and the calculation of an appropriate avoided conversion discount factor (following the requirements in subchapter 5.3.1);
 - (8) Where the anticipated alternative land use is commercial, industrial, residential, or agricultural use, indicate the maximum slope of the project area;

- (9) Where the anticipated alternative land use is mining, describe the extent of mineral resources existing in the project area; and
- (10) Where the anticipated alternative land use is commercial, industrial, residential or recreational use, indicate:
 - (A) The proximity of the project area to metropolitan areas;
 - (B) The proximity of the project area to grocery and fuel services and accessibility of those services; and
 - (C) Population growth (people per year) within 180 miles of the project area.

7.2. Offset Project Data Report

- (a) The Offset Project Operator or Authorized Project Designee must submit Offset Project Data Reports for each year of the project life according to the reporting schedule in section 95976 of the Regulation.
- (b) A forest project is considered automatically terminated (see subchapter 3.5.1) if the Offset Project Operator or Authorized Project Designee does not report data at required intervals.
- (c) The listing information in subchapter 7.1 must be included in the initial Offset Project Data Report, and is subject to verification at the initial and all subsequent offset project verifications.
- (d) Reforestation projects as qualified in subchapter 5.1.1(b)(2) can defer the items that are marked with an asterisk until submission of the Offset Project Data Report that will undergo the second site-visit verification. Reforestation projects for which an initial inventory is deferred are not eligible to receive ARB or registry offset credits until after the second verification.
- (e) All documents that reference carbon stocks must be submitted with the oversight of a Professional Forester. If the offset project is located in a jurisdiction without a Professional Forester law or regulation, then a Professional Forester must either have the Certified Forester credentials managed by the Society of American Foresters, or other valid professional forester license or credential approved by a government agency in a different jurisdiction.

(f) The Offset Project Operator or Authorized Project Designee must provide the Offset Project Data Report(s) undergoing verification to a verification body at least ten working days prior to the start of any scheduled verification site visit.

7.2.1. Annual Reporting

- (a) The Offset Project Operator or Authorized Project Designee must submit the information required by section 95976 of the Regulation and the following information:
 - (1) Offset project name;
 - (2) ARB project ID number;
 - (3) Offset project type (reforestation, improved forest management, or avoided conversion);
 - (4) Contact information, including name, phone number, mailing address, physical address (if different from mailing address) and email address for:
 - (A) Offset Project Operator;
 - (B) Authorized Project Designee (if applicable);
 - (C) The person submitting the information; and
 - (D) Any technical consultants;
 - (5) CITSS ID number for the:
 - (A) Offset Project Operator; and
 - (B) Authorized Project Designee (if applicable);
 - (6) Date OPDR completed;
 - (7) Reporting period start and end dates;
 - (8) Statement as to whether the forest project and associated project lands have met and been in compliance with all local, state, or federal regulatory requirements during the reporting period. If not, an explanation of the noncompliance must be provided;
 - (9) Statement as to whether all the information submitted for project listing is still accurate. If not, provide updates to the relevant listing information;
 - (10) *Updated estimate of the project area's carbon stocks for each of the required carbon pools. The estimate must reflect the appropriate confidence deduction as determined by appendix A;

- (11) *The appropriate confidence deduction for the forest carbon inventory following the requirements and methods in appendix A;
- (12) *An explanation of any decrease over any 10 consecutive year period in the standing live tree carbon pool;
- (13) Any changes in the status of the forest owner(s) including, if applicable per subchapter 3.1, the acquisition of new forest landholdings;
- (14) A description of how the project meets, or will meet, the natural forest management criteria (refer to table 3.1), including progress on criteria that have not been fully met in previous reporting periods;
- (15) *An estimate of reporting period harvest volumes (may be reported in tCO₂e or tCO2e/acre as appropriate) and associated carbon in harvested wood products;
- (16) *Estimated mill efficiency, as determined following the method in appendixC:
- (17) The baseline carbon stock estimates for all required carbon pools for the reporting period, as determined following the requirements in chapter 5 and approved at the time of the project's initial verification;
- (18) *An estimate of secondary effects, following calculation steps and/or factors provided in chapter 5;
- (19) The avoided conversion discount factor, as determined following the requirements of subchapter 5.3.1 and approved at offset project's initial verification:
- (20) A calculation of total net GHG emission reductions and GHG removal enhancements (QR_y in equation 5.1) for the reporting period, following the requirements in chapter 5;
- (21) If a reversal has occurred during the previous reporting period, the report must include a written description and explanation of the reversal, whether the reversal has been classified as intentional or unintentional, and the status of compensation for the reversal;
- (22) *The offset project's reversal risk rating, as determined following the requirements in appendix D;
- (23) *A calculation of the offset project's forest buffer account contribution; and

- (24) *The initial Offset Project Data Report must also include the following as separate attachments:
 - (A) Projections of baseline and actual harvesting volumes from the project area over 100 years (may be reported in tCO₂e or tCO2e/acre as appropriate);
 - (B) If the forest project is located on public land, provide documentation demonstrating explicit approval of the offset project's management activities and baseline including any public vetting processes necessary to evaluate management and policy decisions concerning the offset project;
 - (C) The complete carbon inventory methodology that meets the requirements of appendix A (to be submitted as a separate document);
 - (D) The complete modeling plan methodology that meets the requirements of appendix B (to be submitted as a separate document); and
 - (E) The final baseline incorporating all required carbon pools portrayed in a graph depicting time (100 years) in the x-axis and metric tons CO₂e in the y-axis. The graph must be supported with written characterizations that explain any annual changes in baseline carbon stocks over time.

7.2.2. Additional Reporting for Verification Years

- (a) Forest projects must be verified at least every six years.
- (b) If verification is less frequent than annual, Offset Project Data Reports must include the following additional information:
 - (1) Annual estimates of the project area's carbon stocks for each of the required carbon pools reported during each reporting period since the last verification. The estimates must reflect the appropriate confidence deduction as determined by appendix A;
 - (2) Confidence deduction for the forest carbon inventory applied for each reporting period since the last verification for the project, if applicable;
 - (3) Baseline carbon stock estimates for all required carbon pools reported during each reporting period since the last verification;

- (4) Estimate of harvest volumes and associated carbon in harvested wood products reported during each reporting period since the last verification;
- (5) Estimate of secondary effects reported during each reporting period since the last verification;
- (6) If a reversal has occurred during the previous six years, the report must provide a written description and explanation of the reversal, whether the reversal has been classified as intentional or unintentional, and the status of compensation for the reversal;
- (7) Calculation of the offset project's forest buffer account contribution for each reporting period since the last verification; and
- (8) Calculation of total net GHG emission reductions and GHG removal enhancements (QR_y in equation 5.1) reported for each reporting period since the last verification.

Chapter 8. Verification

- (a) Offset Project Data Reports must be verified for the duration of the project life in accordance with the regulatory verification requirements in subarticle 13 of the Regulation and this protocol.
- (b) Except as allowed for the second verification of reforestation projects, ARB requires that an ARB-accredited third-party verification body review and assess all reported data and information for a forest project and conduct a site visit at least once every six years.
- (c) The Offset Verification Statement for the initial reporting period must be received by ARB or an Offset Project Registry within 13 months after the conclusion of the Reporting Period for which offset verification services were performed. An Offset Verification Statement for all subsequent reporting periods must conform with the timing for submittal of Offset Verification Statements found in section 95977 of the Regulation.
- (d) If the inventory for a reforestation project is deferred as allowed for in subchapter 5.1.1(b)(2), the timing of the second verification is at the discretion of the Offset Project Operator or Authorized Project Designee but must occur within 12 years of the initial verification. Reforestation projects for which an initial inventory is

- deferred are not eligible to receive ARB or registry offset credits until after the second verification.
- (e) Less intensive verification services may be provided in interim years between full verification at the discretion of the Offset Project Operator or Authorized Project Designee, subject to the concurrence of the accredited verification body that conducted the last full verification.
- (f) Less intensive verification is not allowed if:
 - (1) There have been significant changes in methodologies or updates to the forest carbon inventory program;
 - (2) There has been a change in verification body since the previous verification;
 - (3) The forest project is reporting a change to the confidence deduction; or
 - (4) There has been a change to the forest project's reversal risk rating as a result of undertaking fuel treatments to reduce the risk of wildfire.
- (g) At least a less-intensive verification is required anytime there is a change to the forest project's reversal risk rating as a result of employing a qualified conservation easement.
- (h) Forest projects are not eligible to receive a qualified positive offset verification statement.
- (i) Failure to conform to any requirements in this protocol or the Regulation, as applicable, will result in an adverse verification statement.
- (j) A forest project is considered automatically terminated (see subchapter 3.5.1) if the project does not undergo verification at required intervals.

8.1. Full Verification

- (a) Once a full verification begins, changes and/or additions may be made to the inventory, methodology, or modeling in response to the findings of the verifier. A verifier may determine that a follow-up site visit is required to assess the appropriateness of these changes. An updated Offset Project Data Report must be provided to the verification body prior to any follow-up site visit.
- (b) In addition to the offset project verification requirements in the Regulation, verification of Offset Project Data Reports for forest projects must include:
 - (1) During the initial full verification, a detailed review of:

- (A) All required listing including documentation and maps to verify the boundaries and acreage of the project area enrolled in a forest project;
- (B) The complete inventory methodology; and
- (C) The modeling plan, assumptions, and silvicultural prescriptions applied to produce the project baseline; and
- (2) During every full verification, including the initial verification, the following is required of the offset verifier:
 - (A) A detailed review of the forest carbon inventory, including:
 - 1. Inventory methodology and sampling design;
 - 2. Inventory update processes;
 - 3. Measurement of sample plots and sample plot locations;
 - 4. Lifetime and updating of sample plots, as applicable;
 - 5. Stratification methods, if applicable;
 - 6. Biomass equations and calculations;
 - 7. Incorporation of growth and harvest modeling and data; and
 - Documentation of inventory methods and procedures, including procedures for data quality assurance and quality control;
 - (B) Review of application of appropriate confidence deductions, if applicable;
 - (C) Review reversal risk rating calculation;
 - (D) Review of conformance with natural forest management criteria and sustainable harvesting requirements, if applicable;
 - (E) Evaluate conformance with harvest unit size and buffer area requirements, if applicable;
 - Open canopy harvest units, harvest units with an area of 3 acres or greater that the offset verifier determines to have less than 50 square feet of basal area retention are subject to inspection for compliance with the size limitations and the buffer area requirements;
 - Verifiers must use professional judgment as determined by the Registered Professional Forester when assessing the basal area

retention levels, size limitations, and buffer area requirements and may make determinations by visual inspection, if obvious, or sampling according to the following basal retention sampling guidance:

- Establish a 2-chain systematic grid within each harvest unit or buffer area sampled. Field distances may be achieved through pacing or a more accurate means;
- b. The initial point must be placed 2 chains into the harvest unit or buffer area perpendicular to an access point, such as a road, trail, or watercourse. A compass bearing must be established and utilized throughout the sampling activity, with a compass bearing at 90 degrees to the initial compass bearing used to navigate to other sample points in the grid;
- c. Navigate through the harvest unit or buffer area by selecting a course of successive sample points that initiate in the lowest stocked area and proceed to higher stocked points within the harvest unit;
- d. Sampling must be conducted for basal area retention and performed using a prism, relaskop, or angle gauge using a basal area factor that will yield 6-10 trees on average at each sample point throughout the harvest unit; and
- e. Stop sampling after completing a minimum of 5 sample points and when the average basal area retention calculated in the harvest unit or buffer area meets or exceeds 50 square feet of basal retention area per acre;
- Projects that fail to meet the size and adjacency requirements during any full verification cannot receive a positive offset verification statement for that reporting period until the project is found to be in compliance with the size and retention requirements described in this section;
- (F) Review documentation and data supporting the information reported in the Offset Project Data Report; and

(G) Use of sequential sampling methodology to verify forest carbon inventories following the methods in subchapter 8.1.1.

8.1.1. Sequential Sampling

- (a) The offset verifier must re-measure existing monumented sample plots when all plot locations within a project area can be found and it is statistically appropriate. If any portion of a project area's sample plots cannot be relocated or measurement of project sample plots is not statistically appropriate, the verifier must install sample plots independent of the project's sample plots. The verification approach will determine whether a paired or unpaired test will be used by the verifier.
- (b) The verification procedures described below must be applied independently for each applicable carbon pool or applicable combination of pools that are included in the offset project boundary:
 - (1) Standing live and dead trees;
 - (A) If the Offset Project Operator or Authorized Project Designee did not combine sample data for standing live and standing dead trees, the offset verifier must conduct the analysis for standing live and standing dead trees independently;
 - (B) If the Offset Project Operator or Authorized Project Designee combined the measurement of standing live and standing dead trees, the offset verifier will analyze the combined pools; and
 - (C) If the Offset Project Operator or Authorized Project Designee combined standing live and standing dead trees and the offset verifier's finding for that combined pool does not trend toward agreement with the Offset Project Operator's or Authorized Project Designee's data, the carbon pools may not be disaggregated unless the Offset Project Operator or Authorized Project Designee revises the inventory to disaggregate the pools and a new set of sampling occurs by the verifier to determine agreement for each pool independently.;
 - (2) Shrubs and herbaceous understory (only applicable to reforestation projects); and

- (3) Soil (if the project meets the threshold to include soil carbon due to site preparation, see tables 4.1, 4.2, and 4.3).
- (c) The offset verifier must determine for each applicable pool or combination of pools if the Offset Project Operator or Authorized Project Designee has stratified the project area into strata that reflect common characteristics that influence carbon stocks.
 - (1) When a carbon pool or combination of pools have been stratified into five or less strata for the purposes of estimating the forest project's inventory, the offset verifier must select three strata, or the maximum number of strata if less than three, based on the offset verifier's evaluation of risk.
 - (2) When a carbon pool or combination of pools have been stratified into six or more strata for the purposes of estimating the forest project's inventory, the offset verifier must select a minimum of three strata, based on the offset verifier's evaluation of risk. The strata selected for sampling must represent a total sum of at least 50% of the total sum of carbon stocks measured in CO₂e. Sampling of more than three strata may be required.
 - (3) Selection of strata must be based on the following:
 - (A) The offset verifier must weigh risk and efficiency based on appropriate criteria. The offset verifier may presume risk exists in the highest stocked stratum, strata that are unique or difficult to access due to topographical, vegetative, or other physical barrier, strata where health and disease could impact the project's inventory, strata that represent a large portion of the project's inventory due to the area they represent, the vegetation heterogeneity of strata, or any other risk perceived by the offset verifier;
 - (B) The determination of risk must be applied to the stratum as a unit and not individual stands of a given stratum; and
 - (C) Consideration of risk must be based on the overall importance of a given stratum to the project's total stocks and the presumption that any given stratum is inaccurately measured.
 - (4) If the project area has not been stratified or there are less than 3 strata, the offset verifier must locate the plots or clusters using a process of their own

design consistent with the objectives of a random, risk-based, and efficient approach.

- (d) Selection of stands must be based on the following:
 - (1) The offset verifier will query, or request that the Offset Project Operator or Authorized Project Designee query, the set of stands that are associated with the strata selected;
 - (2) The queried stands must have an identifier which can be based on the Offset Project Operator or Authorized Project Designee's identification convention or one assigned by the offset verifier;
 - (3) Stands within a given stratum must be independently selected using a random selection design; and
 - (4) The selected stands must be mapped and labeled with the random number to assist in developing a strategy to perform field sampling activities.
- (e) Selection of verification plots must be based on the following:
 - (1) The offset verifier will sample plots consistent with the objectives of a random, risk-based and efficient approach;
 - (2) Verification plots must reflect the variability in tree species, heights, and diameters existing in the project area;
 - (3) The offset verifier may choose to sample project plots within a stand using clustering or systematic approaches to facilitate efficiency. If the offset verifier uses a cluster design, the mean of the cluster accounts for one observation (plot);
 - (4) Plots, or clusters, must be independently selected within a stand using a random or systematic design. If the offset project is not stratified for each applicable carbon pool, the offset verifier must allocate the plots or clusters on a randomized basis;
 - (5) No more than 6 plots or clusters can be assigned to a stand, unless the groups of plots required for verification exceed the number of stands that exist for the offset project; and
 - (6) The minimum number of sample plots varies by project size and number of strata (table 8.1). The number of plots necessary for agreement may

require additional plot measurements beyond the minimum required and may differ by stratum.

Table 8.1. Minimum number of sample plots in sequence, as a function of project size

	Number	Project Acres				
Test	of Strata	<100	100 - 500	501 - 5,000	5,000 - 10,000	>10,000
	6+	3	3	4	4	5
	3-5	3	3	4	5	6
Paired/Unpaired	2	4	6	8	10	12
	1	8	12	16	20	24

- (f) Plots or clusters must be measured as follows:
 - (1) Plots may be measured and assessed one at a time or in reasonable batches that correspond to logistical realities such as crew-days of effort;
 - (2) For efficiency, it is acceptable for the offset verifier to relocate to a new area at the beginning of a day without having completed all the plots in the previous day;
 - (3) It is required that the offset verifier apply the random order selection in the sampling process. For efficiency purposes, the offset verifier may skip the random order on a temporal basis as long as the sequential analysis includes the ordered set of stands. This may provide significant efficiencies when selected stands and/or plots are in close geographic proximity and it is hypothesized that the stopping rules will require the full number of plots; and
 - (4) All tree heights in plots selected for sequential sampling must be measured. Verifiers may not use regression estimators nor estimate heights in place of plot-based field measurements of heights.
- (g) Sequential approaches have stopping rules rather than fixed sample sizes to indicate a successful agreement. With each successive plot, or series of plots, analyzed by the offset verifier, the stopping rules indicate to the offset verifier to:
 - Continue to the next plot(s) since the results do not indicate either a bias or an agreement and further testing is required;
 - (2) Stop as the testing indicates bias; or
 - (3) Stop as the testing indicates agreement.

- (h) For effective application of the sequential statistics in the field, the offset verifier must use their discretion to determine if the stopping rules have been met for each stratum:
 - (1) After the measurement of each plot;
 - (2) After the minimum number of plots per stratum are collected;
 - (3) After sampling additional plots, as determined to be necessary by the offset verifier and agreed upon with the Offset Project Operator or Authorized Project Designee; or
 - (4) The verifier may defer the determination until no later than the end of each day of sampling, which will include the full set of plots measured in that day.
- (i) When a stopping rule is met then the result is evaluated.
 - (1) Verification is successful after a minimum number of successive plots in a sequence indicate agreement within the specified tolerance bounds described in subchapter 8.1(k) and no bias is detected.
 - (2) Where the stopping rules indicate the presence of a bias, additional verification plots may be collected after that time if it is felt that random chance may have caused the test to fail and a convergence towards agreement is expected with additional samples.
- (j) There are two possible statistical procedures that can be applied to the sequential sampling data. A paired test must be used when existing monumented sample plots were re-measured. An unpaired test must be applied when plots installed by the verifier were measured.
- (k) The range of acceptable error (δ, delta) is fixed at 10 percent. If, through repeated verification effort, the carbon estimate does not pass the sequential sampling methodology with an acceptable range of error, the verifier must provide an opportunity for the Offset Project Operator to correct the error through an amendment to the Offset Project Data Report and/or inventory prior to issuing an adverse verification statement.
- (I) Because each stratum is tested independently, it is possible for a project with multiple strata to partially pass the unpaired test (i.e., one or more stratum passes the sequential sampling test while one or more stratum does not). In this case:

- (1) A verification body must allow the Offset Project Operator or Authorized Project Designee to correct errors in the strata that do not pass the sequential sampling test; and
- (2) If the Offset Project Operator or Authorized Project Designee chooses to reinventory the strata that did not pass or take similar action in order to correct the issue, the verifier must conduct a follow-up site visit to:
 - (A) Re-sample the strata with a new plots selected using the methodology of subchapter 8.1.1; and
 - (B) Apply the sequential sampling technique per subchapter 8.1.1;
- (3) If randomization results in the inclusion of plots that have already been sampled during a previous site visit and that information has been shared with the Offset Project Operator, Authorized Project Designee, forest owner(s) or its affiliates during that site visit, the offset verifier must indicate they have tested for bias; and
- (4) If any changes are made to the inventory of strata that previously passed sequential sampling, the appropriateness of those changes must be evaluated by the verifier prior to completion of verification services and may warrant a subsequent site visit.

8.1.1.1. Paired Plots

- (a) The statistical test for paired plots is based on a comparison of the verifier's measurements of plots within a selected stratum, calculated as CO₂e compared to the Offset Project Operator's or Authorized Project Designee's measurements of plots, which may include any adjustments for growth.
- (b) The verifier must use alpha (α) = 0.05 and beta (β) = 0.20.
- (c) The null hypothesis (H_0) is that the verifier's plots and project plots are equal.
- (d) The following procedure is appropriate for the paired test and must be utilized by verifiers:
 - (1) Sample and measure at least the minimum number of plots required in table 8.1;
 - (2) Use equation 8.1 to determine if stopping rule has been met;

Equation 8.1. Stopping Rule for Paired Plots Evaluate: $[(Z_{\alpha} + Z_{\beta})^2 \times S_n^2] / D^2$ Where. Z_{α} $= \alpha/2\% N(0,1) = 1.645$ = $\beta/2\%$ N(0,1) = 0.8416 Z_{β} S_n^2 = Sample variance of the differences D = δ × stratum average estimate δ = 0.10 Number of verification plots measured If result < n, then stop and evaluate results using equation 8.2 If result ≥ n, then take another sample

(3) If stopping rule is met, evaluate results using equation 8.2;

(4) If H₀ was rejected then additional samples may be taken as long as the offset verifier is of the opinion that there is a chance that H₀ may be accepted based on the variability and trend observed.

8.1.1.2. Unpaired Plots

- (a) The statistical test for unpaired plots is based on a comparison of the average CO₂e estimates for each stratum between the verifier plots and the Offset Project Operator's or Authorized Project Designee's plots.
- (b) The null hypothesis (H₀) is that the verifier's and project's averages are equal.
- (c) The offset verifier must use α =0.05 to control for error; the β is not specified because the method is constructing a confidence interval rather than a test.

- (d) The following procedure is appropriate for the unpaired test and must be utilized separately for each stratum by verifiers:
 - (1) Sample and measure at least the minimum number of plots required in table 8.1;
 - (2) Use equation 8.3 to determine if stopping rule has been met;

Equation 8.3. Stopping Rule for Unpaired Plots

Evaluate: $(a^2/D^2) \times (S_n^2 + S_P^2)$

Where,

D

a = The percentile from a standard normal distribution for one half of alpha; is 1.96

for α =0.05 = $\delta \times \text{Stratum average estimate}$

 $\delta = 0.10$

 S_n^2 = Sample variance of the differences

 S_P^2 = Sample variance of the stratum plots

n = Number of verification plots measured (Note: $n = n_P + n_V$)

If result < n, then stop and evaluate results using equation 8.4

If result ≥ n, then take another sample

(3) If stopping rule is met, evaluate results using equation 8.4;

Equation 8.4. Evaluation of Null Hypothesis for Unpaired Plots

Construct a confidence interval for: $T_n \pm D$ Where.

 $T_n = \bar{X}_p - \bar{X}_n$

 \bar{x}_p = Stratum mean

 \bar{X}_n = Verification mean after sample n D = $\bar{\Delta} \times Stratum$ average estimate

 $\delta = 0.10$

 $|\bar{X}_N|$ = Absolute value of sample mean of the differences

If the confidence interval includes zero, then accept H_0 Otherwise, reject H_0

- (4) If H₀ was rejected then additional samples may be taken until as long as the verifier is of the opinion that there is a chance that H₀ may be accepted based on the variability and trend observed; and
- (5) If the stopping rule cannot be met within 100 plots, then apply a standard unpaired t-test comparison using alpha of 0.05 and beta of 0.80.

8.2. Less-Intensive Verification

- (a) A less intensive verification of an Offset Project Data Report only requires data checks and document reviews of an Offset Project Data Report based on the analysis and risk assessment in the most current sampling plan developed as part of the most recent full offset verification services.
- (b) A less intensive verification does not require a site visit.
- (c) This level of verification may only be used if the verification team can provide findings with a reasonable level of assurance.
- (d) During less intensive verification of forest projects, the verification team must:
 - Conduct data checks and carefully review data and calculations contained within the Offset Project Data Report; and
 - (2) At a minimum, review documentation supporting the data and calculations in the Offset Project Data Report, including:
 - (A) The data used to update the forest carbon inventory and any new sample plot measurements;
 - (B) Updates in growth and yield models;
 - (C) Updates to timber harvest plans and other regulatory documentation related to timber harvest; and
 - (D) Documentation of timber sales.

8.3. Verification of Multiple Reporting Periods

- (a) If verification is less frequently than annual, the verification team must:
 - (1) Review and evaluate reported data specified in subchapter 7.2.2 separately for each reporting period; and
 - (2) Issue individual Offset Verification Statements for each reporting period.

8.4. Verification Team

- (a) Each verification team must include the following:
 - (1) At least one professional forester that takes an active role in reviewing the forest carbon inventory program and conducting the site visit;
 - (2) At least one individual with demonstrated competence in forest biometrics through:

- (A) A master's degree in statistics or forest biometrics, or another closely related science that includes 12 semester or 16 quarter hours of forest biometrics, sampling design and/or statistics coursework; or
- (B) University coursework that includes 12 semester or 16 quarter hours of forest biometrics, sampling design and/or statistics coursework, and at least two years of experience sampling, developing, implementing and analyzing forest biomass or carbon inventories;
- (3) At least one individual with demonstrated knowledge of and competence in the use of forest growth and yield models, and demonstrated experience working with the model used in the forest carbon inventory being verified. Such experience must include at least two years of university or other professional coursework and/or project experience demonstrating competency in the use of the model; and
- (4) An ARB-accredited Forest Offset Project Specialist.
- (b) An explanation demonstrating that the verification team includes individuals with the required experience and expertise must be included in the Notice of Verification Services.
- (c) The required experience and expertise may be demonstrated by a single individual, or by a combination of individuals.

Appendix A. Developing an Inventory of Forest Project Carbon Stocks – Quantification Methodology

A forest project's carbon inventory is used as the basis for modeling and estimating carbon stocks in a forest project's baseline (following the requirements of chapter 5 and appendix B) and used to quantify actual carbon stocks during the project life (following the requirements of chapter 5). Offset Project Operators or Authorized Project Designees must perform the following steps when developing the forest project's carbon inventory:

- (a) Describe and document the activities and land use patterns that influence carbon stocks in the project area. This information will be reviewed during verification and should be used to help inform the initial design of the forest inventory and the estimations of carbon stocks. Include descriptions of:
 - (1) Species composition;
 - (2) Vegetation types;
 - (3) Age class distribution;
 - (4) Topography;
 - (5) Land pressures;
 - (6) Climate;
 - (7) Harvesting practices employed;
 - (8) Management history and planned management activities;
 - (9) Known or potential disease(s) that may affect the health of the trees in the project's inventory, specifically above-ground standing live and dead trees;
 - (10) Legal and financial constraints;
 - (11) Ownership structure; and
 - (12) Existence of conservation easement(s).
- (b) Develop and document a carbon inventory methodology. The Offset Project Operators or Authorized Project Designee is responsible for determining appropriate sampling methodologies for each required carbon pool. Inventory methods must be capable of quantifying carbon stocks for required onsite carbon pools to a high degree of accuracy. All sampling methods and measurement standards must be statistically sound and must be reviewed for statistical validity

and conformance during verification. A complete carbon inventory methodology must include:

- (1) A description of the Offset Project Boundary and a list of all onsite carbon pools included in the Offset Project Boundary (see tables 4.1, 4.2, and 4.3 to determine which onsite carbon pools are included and quantified from inventory measurements);
- (2) Stratification rules (pre- and post-sampling), if applicable, that include a map of vegetation strata, results of stratification (area by strata), tools for application (such as GIS, aerial photos, etc.), and a description of how boundaries were determined (stratification is not required, but it may simplify verification);
- (3) The types of sample plots, plot layout, and location of plots and description of monumenting procedures;
 - (A) Temporary flagging of plot center, as is customary to allow for check cruising, is required to ensure ongoing inventory quality and allow for offset verifiers to visit plots when verifying inventory procedures;
 - (B) If permanent plots are used, which are statistically efficient for stock change estimates, permanent plot monumenting must be sufficient for relocation; and
 - (C) Plot centers must be referenced on maps, preferably with GPS coordinates;
- (4) Standards for tree and plot size;
- (5) Forest carbon inventory methodology and sampling procedures for each required onsite carbon pool, with references clearly documented. These procedures must be detailed enough so that any qualified forester would be able to accurately repeat the previous measurements and must include descriptions of:
 - (A) Tools used for height measurement, diameter measurement, and plot measurement;
 - (B) Where and how to measure parameters used in volume and biomass equations, models, and associated calculations such as DBH and

- height (including for irregular trees). These procedures must be consistent with the requirements in table A.1;
- (C) How structural loss is assessed when standing live and standing dead trees are missing biomass (cavities, broken tops, or other deformities that reduce biomass in trees);
- (D) How to classify dead wood; and
- (E) Any other aspects of sampling where a consistent method needs to be documented;
- (6) The frequency for updating or replacing sample plots and the forest carbon inventory as a whole;
 - (A) Any plot data used for deriving the forest carbon inventory estimates have been sampled within the last 12 years;
 - (B) The scheduling of plot sampling may occur in one time period or be distributed over several time periods;
 - (C) Either approach is acceptable so long as an inventory of the entire project area (its required carbon pools and corresponding sample plots) is completed within 12-year intervals;
- (7) Description of data management systems and processes, all analytic methods, calculation methodologies, volume and biomass equations and models used to translate field measurements into volume and/or biomass and carbon estimates for each of the carbon pools included in the offset boundary;
- (8) A documented quality assurance/quality control (QA/QC) plan including procedures for internal review to ensure that standard operating procedures are being followed. The QA/QC plan must include procedures for:
 - (A) Assessing and ensuring the quality of data collection;
 - (B) Transfer and archiving of field data;
 - (C) Procedures for data entry and analysis and data maintenance and archiving; and
 - (D) Any other relevant procedures to ensure quality and consistency in the collection and maintenance of data used to compile Offset Project Data Reports;

- (9) A change log documenting any changes in the inventory methods or volume and biomass equations used to calculate carbon stocks; and
- (10) Standard procedures for updating the forest carbon inventory, including documented procedures to account for:
 - (A) Harvest;
 - (B) Growth;
 - (C) Mortality;
 - (D) Disturbance;
 - (E) Incorporating new inventory and plot data;
 - (F) Retiring older sample plots;
 - (G) Changes in modeling, as allowed under appendix B; and
 - (H) Application of appropriate confidence deduction.

Table A.1. Minimum requirements for field measurements

Carbon Pool	Requirement	Description of Requirement
	Tree Selection	All tree species within the project area must be measured regardless of the merchantability of the trees.
	Diameter at Breast Height	The minimum diameter at breast height must be stated in the methodology and must not be greater than 5 inches.
Standing Live Tree Carbon Stocks	Height Measurements	Heights must be measured as per the inputs required by the volume models and/or biomass equations for each species and re-measured during subsequent updates to the inventory. If the project's growth and yield model imputes heights utilizing the model's own data points (but accepts measured height) height measurements collected in the field or derived from field inventory must be used in the model. In interim years when inventory data is modeled, DBH and height estimate outputs from the model may be used as the basis for carbon calculations. A portion of heights may be estimated as long as the height estimate methodology and overall inventory method employed results in an inventory that is capable of being quantified at the plot level to a high degree of accuracy, designed such that any qualified forester would be able to accurately repeat the previous measurements, whereby the verifier reviews the inventory sampling methodology and agrees that all sampling methodology and measurement standards are statistically sound. All field measurements within a project area are subject to passing sequential sampling and verification.
	Missing Biomass	Standing live trees may have cavities, broken tops or other deformities that reduce biomass in the tree. Standing live trees may have cavities, broken tops, or other deformities that reduce biomass in the trees. Inventory methodology must include a standardized approach and description of how deductions are estimated to account for missing biomass. Parameters required to adjust biomass accordingly must be collected during field measurements.
Standing Dead Tree	Merchantability of Trees	All tree species within the project area must be measured regardless of the merchantability of the trees.
Carbon Stocks	Diameter at Breast Height and Top	The minimum diameter at breast height must be stated in the methodology and must not be greater than 5 inches. The minimum height of standing dead trees is 15'. The method must include how volume is derived where a total height does not

	Diameter Measurements	exist (i.e., where the tree is broken).
	Height Measurements	Height must be measured as per the inputs required by the volume models and/or biomass equations for each species and re-measured for subsequent updates to the inventory.
	Missing Biomass	Standing dead trees may have cavities, broken tops or other deformities that reduce biomass in the tree. Inventory methodology must include a standardized approach and description of how deductions are estimated to account for missing biomass. For projects in California, Oregon, and Washington, adjustments for decay and structural loss must be incorporated in the sampling design and reflected in the project inventory accounting methodology, using Harmon et al (2011) decay class. For projects in the other 45 states, adjustments for decay and structural loss must be incorporated in the sampling design and reflected in the project inventory accounting methodology using Domke et al (2011) decay and structural loss adjustment factors for projects using the Component Ratio Method (CRM).
Shrubs and Herbaceous Understory	Sampling Methodology	The most applicable biomass estimation methods may be used, including photo series, the estimation functions from published papers, direct sampling, or combinations of approaches. Projects may use the sampling methodology prepared by Brown, Shoch, Pearson, & Delaney (2004) or an alternative methodology. Alternative methodologies need to be reviewed and approved by ARB and verified by the verification body.
Soil Carbon	Sampling Methodology	Use the soil sampling methodology prepared by Brown, Shoch, Pearson, & Delaney (2004).

- (c) Inventory methods and sampling procedures, once established and approved at verification, must be consistent over the life of the project. If new methodologies are adopted, they must achieve an equal or greater accuracy relative to the original sampling design. Any changes to inventory methods or calculations must be documented and justified in the change log.
- (d) Conduct the field inventory per the carbon inventory methodology. If a preexisting forest inventory is used to develop a forest carbon inventory, all steps in this appendix must be followed to ensure the existing inventory meets the requirements of this protocol.
- (e) Offset Project Operators or Authorized Project Designees must keep a distinct inventory for each required carbon pool. Reforestation projects must further distinguish between pre-existing trees and planted trees when inventorying standing live carbon; pre-existing trees do not need to be inventoried until the offset project first seeks verification of GHG emission reductions and GHG removal enhancements.

- (f) Estimate the carbon in the above-ground portion of standing live trees⁵:
 - Apply allometric equations provided on the Forest Offset Protocol
 Resources section of ARB's website to estimate volume and biomass from the DBH and height measurements;
 - (2) Adjust the calculation for standing live trees to account for missing portions (i.e., cavities, broken tops or other deformities) according to the methods described in the Offset Project Operator's or Authorized Project Designee's carbon inventory methodology;
 - (3) Multiply the derived estimate of biomass by 0.5 to calculate the mass (kg) in carbon. This product must be multiplied by 0.001 tons/kg to convert the mass to metric tons of carbon. This product must be multiplied by 3.664 to convert to MT CO₂e; and
 - (4) Calculate the carbon in above-ground standing live trees in MT CO₂e/acre.
- (g) Estimate the carbon for the above ground portion of standing dead trees⁶, adjusting for structural loss in standing dead trees. Apply allometric equations provided on the Forest Offset Protocol Resources section of ARB's website to estimate carbon in standing dead trees in advanced stages of decay by:
 - (1) Estimating the gross and sound volume from field measurements;
 - (2) Converting sound volume to biomass;
 - (3) Converting biomass in each tree component to carbon; and
 - (4) Incorporating density reduction factors and structural loss adjustments
 - (A) For projects located in California, Oregon, Washington, and Alaska: apply density conversion factors based on decay class from Harmon et al. (2011); and
 - (B) For projects located outside of Alaska, California, Oregon, and Washington: use the steps in Domke et al. (2011)
 - (5) Calculate the carbon in above-ground standing dead trees in MT CO₂e/acre.

⁵ Biomass equations for the Alaska region directly estimate biomass and carbon and do not require tree volume to be computed prior to converting to biomass and carbon mass estimates.

⁶ Biomass equations for the Alaska region directly estimate biomass and carbon and do not require tree volume to be computed prior to converting to biomass and carbon mass estimates.

- (h) Estimate the carbon in the below-ground portion of standing live and dead trees by applying plot-level allometric equations provided on the Forest Offset Protocol Resources section of ARB's website.
 - (1) For projects located in California, Oregon, Washington, and Alaska: sum the above-ground standing live and above-ground standing dead biomass and then apply the methodology described in Cairns, Brown, Helmer, & Baumgardner (1997) at the plot level to estimate below-ground biomass density based on above-ground biomass density in tons per hectare. Application of Cairns must be consistent across same for both baseline and project activity.
 - (2) For projects located outside of Alaska, California, Oregon, and Washington: apply the component ratio method to estimate below-ground biomass.
 - (3) Convert the carbon in below-ground standing live trees into MT CO₂e/acre.
- (i) For carbon pools that are stratified, enter the information derived from the preceding steps into table A.2. Table A.2 requires the Offset Project Operator or Authorized Project Designee to identify the metric tons CO₂e by stratum and identify the percentage of carbon each stratum represents in relation to the total project area. This table provides valuable information to the offset verifiers as they identify areas of risk when planning their site visit.

Table A.2. Summarizing Total Carbon by Carbon Pool and Stratum

Carbon Pool:_____

Strata Name	No. of Plots	Carl	oon (CO₂/a	cre)	Acres	Carbon (CO₂) Total	Percentage Carbon (CO ₂) Total
		Avg	Std. Dev.	Std. Error			
Total							

(j) The metric tons of CO₂e/acre in each carbon pool, as derived from the preceding steps, must be entered in table A.3.

Table A.3. Summarizing Carbon Pools and Total MT CO2e/acre by Carbon Pool

Carbon Pool	Source	Gross MT CO₂e per Acre
Standing Live Tree Above- and Below-ground Carbon Stocks	From sampling results of trees.	
Standing Dead Tree Above- and Below-ground Carbon Stocks	From sampling results of standing dead biomass.	
Shrubs and Herbaceous Understory Carbon (if required)	From sampling results of shrubs and herbaceous understory.	
Soil Carbon (if required)	From sampling results of soil.	

- (k) Determine a confidence deduction based on the sampling error for required onsite carbon pools derived from sampling. The sampling error is calculated for each of the sampled pools at the 90 percent confidence interval and subsequently calculated as a percentage of the mean, using the following steps:
 - Calculate the standard error of the inventory estimate (based on the carbon in all carbon pools included in the forest carbon inventory;
 - (2) Multiply the standard error by 1.645;
 - (3) Divide the result in (2) by the total inventory estimate and multiply by 100. This establishes the sampling error (expressed as a percentage of the mean inventory estimate from field sampling) for a 90 percent confidence interval; and
 - (4) Consult table A.4 to determine the percent confidence deduction that must be applied to the inventory estimate of onsite carbon stocks for the purpose of calculating GHG emission reductions and removals (i.e., variable CD_y in equation 5.1).

Table A.4. Forest carbon inventory confidence deductions based on level of confidence in the estimate derived from field sampling

Sampling Error (% of Inventory Estimate)	Confidence Deduction
0 to 5.0%	0%
5.1 to 19.9%	(Sampling Error – 5.0%) to the nearest 1/10 th percentage
20% or greater	100%

- (I) The confidence deduction must be applied each year to the inventory of actual onsite carbon stocks. A confidence deduction is *not* applied to the forest carbon inventory when it is used to model baseline carbon stocks.
- (m) The confidence deduction must be updated each time the offset project is subject to verification, but must remain unchanged between verifications.
- (n) If increased sampling over time results in a lower confidence deduction at the time of verification, the lower deduction must be applied to inventory estimates in the most recent reporting period subject to verification at that time. ARB or registry offset credits may be issued in the most recent reporting period for any verified increase in quantified GHG emission reductions and GHG removal enhancements associated with the new (lower) confidence deduction.
- (o) If a loss of qualified sampling plots results in a higher confidence deduction, this higher deduction is applied to the inventory estimates in the most recent reporting period subject to verification at that time. Any resulting decrease in quantified GHG emission reductions and GHG removal enhancements from prior years as a result of the increased confidence deduction will be treated as an intentional reversal, and must be compensated pursuant to the Regulation.

Appendix B. Modeling Carbon Stocks – Quantification Methodology

This protocol requires the use of approved empirical-based models to estimate the baseline carbon stocks and project stocks of selected carbon pools within the project area. Field measurements provide the basis for inferring value through the use of these models.

- (a) The following growth models have been approved for use (versions publicly available prior to January 1, 2015):
 - (1) CACTOS: California Conifer Timber Output Simulator;
 - (2) CRYPTOS Emulator;
 - (3) FVS: Forest Vegetation Simulator;
 - (4) SPS: Stand Projection System;
 - (5) FPS: Forest Projection System; and
 - (6) FORSEE: FORest and Stand Evaluation Environment.
- (b) Under this protocol, these models are used to:
 - (1) Estimate a forest project's baseline carbon stocks; and
 - (2) Forecast actual carbon stocks expected under the forest project to determine expected harvesting volumes or updating forest carbon inventories. The limit to the use of models for updating plot data is described in appendix A.
- (c) Inventory data from appendix A must be incorporated into the simulation models to project carbon stocks over time.
- (d) Baseline carbon stocks must be projected forward from the date of the forest project's offset project commencement.
- (e) Inventory plot data may be updated by simulating the diameter and height increment of sampled trees for the length of time between their sampled date and the reporting year. To qualify for this method:
 - (1) The project area must be stratified into even-age management and unevenage management;
 - (2) Diameter increment must be based on the average annual increment of a minimum of 20 samples of radial growth for diameter increment for each 8" DBH (diameter at breast height) class, beginning at 0 – 8" DBH for each

- management (even-age or uneven-age) type. The average annual increment must be added for each year according to the plot's sample date; and
- (3) Height increment must be based on regression curves for each management type (even-age or uneven-age) developed from height measurements from the same trees from which the diameter increment data was obtained. The estimated height must be determined using the regression estimators for the 'grown' diameters as described above.
- (f) If a model has the ability to convert biomass to carbon, it must include all the carbon pools required by this protocol.
- (g) For all versions of ARB-approved models, the formulas, equations, and data embedded within each model must be transparent, such that the reported emissions reductions/removal enhancements are readily and easily traceable and verifiable by the offset verification team.
- (h) The Offset Project Operators or Authorized Project Designee is responsible for developing a modeling plan that addresses all required forecasting or updating of baseline and actual carbon stocks for the forest project. The modeling plan must be approved during verification and must include:
 - (1) A description of all silviculture methods modeled. The description of each silviculture method will include:
 - (A) A description of the trees retained (by species groups if appropriate) at harvest;
 - (B) The harvest frequency (years between harvests); and
 - (C) Regeneration assumptions;
 - (2) A matrix documenting any and all legal constraints that affect forest management activities in the project area. The matrix must include:
 - (A) A description of each constraint;
 - (B) The geographic location for each constraint and the local, state, or federal agency associated with each constraint;
 - (C) A narrative that describes the effect of the constraint on forest management, including disclosure of assumptions used for canopy retention and/or habitat conditions and identification of any required

- temporal conditions (e.g., 10% of inventory maintained as spotted owl habitat by 2030); and
- *A description of the silviculture methods that will be modeled to ensure the constraint is respected;
- (3) A description of the site indexes used for each species and an explanation of the source of the site index values used; and
- (4) A description of the model used and an explanation of how the model was calibrated for local use, if applicable.
- (i) Modeling outputs must include:
 - (1) Periodic harvest, inventory, and growth estimates for the entire project area presented as total carbon tons and carbon tons per acre; and
 - (2) Harvest yield streams on modeled stands, averaged by silviculture method and constraints, which must include the period over which the harvest occurred and the estimated volume of wood removed.
- (j) Projected baseline and actual carbon stocks must be portrayed in a graph depicting time (starting from offset project commencement) in the x-axis and carbon tons in the y-axis. A reference point depicting the initial above-ground standing live tree carbon stocks must be included in the graph. The graph must be supported with written characterizations that explain any annual changes in baseline carbon stocks over time. These characterizations must be consistent with the baseline analysis required in chapter 5.

Appendix C. Estimating Carbon in Wood Products – Quantification Methodology

The carbon stored in wood products over 100 years is included within the offset project boundary of all forest offset projects. Offset Project Operators or Authorized Project Designees must use this appendix to quantify the amount of carbon in harvested wood products for both the baseline and project scenarios.

- (a) Determine the baseline amount of carbon in standing live trees that would have been harvested during the reporting period and stored in wood products over 100 years (BC_{wp,y} to be used in equation 5.1) by doing the following:
 - (1) Derive the amount of carbon in standing live trees that would have been harvested and delivered to a mill during the reporting period.
 - (A) If the growth and harvesting model used to develop the baseline for onsite carbon stocks in chapter 5 provides metric tons carbon in the bole, without bark, for each species that would have been harvested, equations C.1 and C.2 may be skipped and that output data may be used for the amount of carbon in standing live trees that would have been harvested and delivered to a mill during the reporting period (BC_{dm,i,y}) in equation C.3; and
 - (B) If the growth and harvesting model used to develop the baseline for onsite carbon stocks in chapter 5 does not provide metric tons carbon in the bole, without bark, for each species that would have been harvested, determine the amount of carbon in standing live trees that would have been harvested and delivered to a mill during the reporting period (BC_{dm,i,y}) using equation C.1 if based on harvest volume (ft³) or equation C.2 if based green weight (lb.).

Equation C.1. Baseline Carbon Delivered to Mill Using Wood Volume

 $BC_{dm,i,y} = \frac{HW_{vol,i,y} \times WDF_i \times 0.5}{2,204.6}$

Where, BC_{dm,i,v}

 Baseline carbon in standing live trees that would have been harvested and delivered to a mill during the reporting period; calculated separately for each species (MT C)

= Species that would have been harvested in reporting period

y = Reporting period
 HW_{vol,i,y} = Volume of wood, of species i, that would have been harvested during the reporting period according to baseline model (ft³)
 WDF_i = Wood density factor for species i. Obtain wood density factor from Smith et al. if project is located in the Pacific Northwest and from the USFS Wood Handbook if project is located in other regions.
 0.5 = lbs. C/lb. wood
 2,204.6 = lbs. C/MT C

Equation C.2. Baseline Carbon Delivered to Mill Using Green Weight of Wood $\frac{(HW_{gw,i,y}-WW_i)\;x\;0.5}{2{,}204.6}$ Where. = Baseline carbon in standing live trees that would have been harvested and $BC_{dm,i,y}$ delivered to a mill during the reporting period; calculated separately for each species (MT C) Species that would have been harvested in reporting period Reporting period = Green weight of wood, of species i, harvested during the reporting period $HW_{gw,i,y}$ according to baseline model (lb.) = Water weight of wood based on moisture content of the wood, of species i, WW_{i} harvested during the reporting period (lb.) 0.5 = lbs. C/lb. wood lbs. C/MT C 2,204.6

(2) Determine the total amount of carbon in harvested standing live trees delivered to mills that would have been transferred into wood products during the reporting period (CTWP_{i,y}) using equation C.3. If wood product classes cannot be assessed at the species level, carbon weight may be aggregated.

Equation	1 C.3	3. Baseline Carbon Transferred to Wood Products
$CTWP_{i,y} =$	BC	$_{Im,i,y} \times ME_i$
Where,		
CTWP _{i,y}	=	Carbon in harvested standing live trees that would have been transferred to wood products during the reporting period; calculated separately for each species (MT C)
i	=	Species that would have been harvested in reporting period
y	=	Reporting period
$BC_{dm,i,y}$	=	Baseline carbon in standing live trees that would have been harvested and delivered to a mill during the reporting period; calculated separately for each species (MT C)
ME _i	=	Mill efficiency for species i; use the actual efficiency from the mill, if available, or the mill efficiency identified for the project's mill location(s) obtained from the Regional Mill Efficiency Database found on the Forest Offset Protocol Resources section of ARB's website; if the mill efficiency is not available at the species level, an aggregate mill efficiency may be used (%)

0.5 = lbs. C/lb. wood 2,204.6 = lbs. C/MT C

- (3) Determine the average amount of carbon transferred to wood products that would have remained stored in in-use wood products over 100 years (WP_{in-use,y}) by completing the following steps:
 - (A) Determine the percentage of a harvest that would end up in each wood product class during the reporting period, determined separately for each species if data is broken down by species (PC_{i,v}), by:
 - Obtaining a verified report from the mill(s) where the project area's logs are sold indicating the product class categories the mill(s) sold that year;
 - If a verified report cannot be obtained, looking up default wood product classes for the project's assessment area, as given in the Assessment Area Data File associated with this protocol version available in the Forest Offset Protocol Resources section of ARB's website; or
 - If breakdowns for wood product classes are not available from either of these sources, classify all wood products as "miscellaneous;"
 - (B) Enter the percentages into row 1 of table C.1 (PC_{i,y}). Complete a separate table for each species that would have been harvested during the reporting period;
 - (C) Determine the amount of carbon that would have been transferred to each product class, determined separately for each species if wood product classes are broken down by species (CTPC_{i,y}), using equation C.4;

Equation C.4. Baseline Carbon Transferred to In-Use Wood Products by Product Class $CTPC_{i,v} = CTWP_{i,v} \times PC_{i,v}$ Where, $CTPC_{i,v}$ = Carbon transferred to each product class; calculated separately for each species if wood product classes are broken down by species (MT C) i Species that would have been harvested in reporting period = Reporting period $CTWP_{i,v}$ = Carbon in harvested standing live trees that would have been transferred to wood products during the reporting period; calculated separately for each species (MT C) $PC_{i,y}$ = Percentage of harvest that would have ended up in each product class during the reporting period; determined separately for each species if data is broken down by species (%)

(D) Enter the amount of carbon that would have been transferred to each product class (CTPC_{i,y}) into row 2 of table C.1. Complete a separate table for each species that would have been harvested during the reporting period;

Table C.1. Worksheet to Estimate Baseline Long-Term Carbon Storage in In-Use Wood Products

Rows		А	В	С	D	E	F	G
	Wood Product Class	Softwood Lumber	Hardwood lumber	Softwood Plywood	Oriented Strandboard	Non Structural Panels	Miscellaneous Products	Paper
1	% in each class	(X%)	(X%)	(X%)	(X%)	(X%)	(X%)	(X%)
2	Metric tons C in each class	(2A)	(2B)	(2C)	(2D)	(2E)	(2F)	(2G)
3	100-year average storage factor (in-use)	0.463	0.250	0.484	0.582	0.380	0.176	0.058
4	Average C stored in in-use wood products (metric tons)	(4A)	(4B)	(4C)	(4D)	(4E)	(4F)	(4G)

(E) Multiply the values in 2A through 2G by the 100 year average storage factor provided in 3A through 3G and enter the resulting values in row 4 of table C.1; and

(F) Calculate the average carbon, in terms of CO₂e, that would have been stored in in-use wood products over 100 years (WP_{in-use,y}) using equation C.5.

Equation C.5. Average Baseline Carbon Stored in In-Use Wood Products Over 100 Years

 $WP_{in\text{-use},y} = \sum (Row \ 4) \ x \ 3.667$

Where,

*WP*_{in-use,y} = Average carbon that would have been stored in in-use wood products over 100

years during the reporting period (MT CO₂e)

y = Reporting period

Row 4 = Values contained within row 4 of table C.1 (MT C)

3.667 = Carbon to carbon dioxide conversion factor

- (4) Determine the average amount of carbon transferred to wood products that would have remained stored in wood products in landfills over 100 years (WP_{landfill,y}) by completing the following steps:
 - (A) Determine the percentage of a harvest that would end up in each wood product class during the reporting period, determined separately for each species if data is broken down by species (PC_{i,v}), by:
 - Obtaining a verified report from the mill(s) where the project area's logs are sold indicating the product class categories the mill(s) sold that year;
 - If a verified report cannot be obtained, looking up default wood product classes for the project's assessment area, as given in the Assessment Area Data File associated with this protocol version available in the Forest Offset Protocol Resources section of ARB's website; or
 - If breakdowns for wood product classes are not available from either of these sources, classify all wood products as "miscellaneous;"
 - (B) Enter the percentages into row 1 of table C.2 (PC_{i,y}). Complete a separate table for each species that would have been harvested during the reporting period;

(C) Determine the amount of carbon transferred to each product class, determined separately for each species if wood product classes are broken down by species (CTPC_{i,y}), using equation C.6;

Equation C.6. Baseline Carbon Transferred to Wood Products in Landfills by **Product Class** $CTPC_{i,v} = CTWP_{i,y} \times PC_{i,y}$ Where. $CTPC_{i,v}$ = Carbon transferred to each product class; calculated separately for each species if wood product classes are broken down by species (MT C) i Species that would have been harvested in reporting period = Reporting period $CTWP_{i,v}$ = Carbon in harvested standing live trees that would have been transferred to wood products during the reporting period; calculated separately for each species (MT C) $PC_{i,y}$ = Percentage of harvest that would have ended up in each product class during the reporting period; determined separately for each species if data is broken

(D) Enter the amount of carbon that would have been transferred to each product class (CTPC_{i,y}) into row 2 of table C.2. Complete a separate table for each species that would have been harvested during the reporting period;

Table C.2. Worksheet to Estimate Baseline Long-Term Carbon Storage in Wood Products in Landfills

down by species (%)

Rows		А	В	С	D	E	F	G
	Wood Product Class	Softwood Lumber	Hardwood lumber	Softwood Plywood	Oriented Strandboard	Non Structural Panels	Miscellaneous Products	Paper
1	% in each class	(X%)	(X%)	(X%)	(X%)	(X%)	(X%)	(X%)
2	Metric tons C in each class	(2A)	(2B)	(2C)	(2D)	(2E)	(2F)	(2G)
3	100-year average storage factor (landfills)	0.298	0.414	0.287	0.233	0.344	0.454	0.178
4	Average C stored in landfills (metric tons)	(4A)	(4B)	(4C)	(4D)	(4E)	(4F)	(4G)

- Multiply the values in 2A through 2G by the 100 year average storage factor provided in 3A through 3G and enter the resulting values in row 4 of table C.2; and
- (F) Calculate the average carbon, in terms of CO₂e, that would have been stored in wood products in landfills over 100 years (WP_{landfill,v}) using equation C.7.

Equation C.8. Average Baseline Carbon Stored in Wood Products in Landfills Over 100 Years for Use in Equation C.9

If
$$\sum_{n=1}^{y} (AC_{hv,n} - BC_{hv,n}) < 0$$
, then $WP_{landfill,y} = \sum (Row \ 4) \times 3.664$
If $\sum_{n=1}^{y} (AC_{hv,n} - BC_{hv,n}) > 0$, then $WP_{landfill,y} = 0$
Where,

 $WP_{landfill,y}$ = Average carbon that would have been stored in wood products in landfills over 100 years from wood harvested during the reporting period

= Actual amount of carbon in standing live and standing dead trees (whole tree AC_{hvn} including belowground biomass and bark) harvested in reporting period n (MT CO₂e)

 $BC_{hv,n}$ Estimated average amount of carbon in standing live and standing dead trees (whole tree including belowground biomass and bark) that would have been harvested in reporting period n (MT CO₂e)

Reporting period

Row 4 Values contained within row 4 of table C.2; sum values for all species (MT C)

(6) Determine the average annual baseline carbon in wood products that would have remained stored for at least 100 years (BC_{wp,v} to be used in equation 5.1) using equation C.9.

Equation C.9. Total Average Baseline Carbon Stored in Wood Products

$$BC_{wp, y} = \sum_{i} WP_{in-use, y} + \sum_{i} WP_{landfill, y}$$

Where.

 $BC_{wp,y}$ = Average carbon stored over 100 years from wood that would have been harvested during the reporting period (MT CO₂e)

= Average carbon stored in in-use wood products over 100 years from wood that would have been harvested during the reporting period (MT CO₂e)

= Average carbon stored in wood products in landfills over 100 years from wood that would have been harvested during the reporting period (MT CO₂e)

Species that would have been harvested in reporting period

= Reporting period

- (b) Determine the actual amount of carbon in standing live trees harvested during the reporting period and stored in wood products over 100 years (AC_{wp,y} to be used in equation 5.1) by doing the following:
 - (1) Determine the amount of carbon in standing live trees harvested and delivered to a mill during the reporting period (BC_{dm,i,y}) using equation C.10 if based on harvest volume (ft³) or equation C.11 if based green weight (lb.);

Equation C.7. Average Baseline Carbon Stored in Wood Products in Landfills Over 100 Years

 $WP_{landfill,y} = \sum (Row 4) \times 3.667$

Where.

 $WP_{landfill,y}$ = Average carbon that would have been stored in wood products in landfills over

100 years during the reporting period (MT CO₂e)

y = Reporting period

Row 4 = Values contained within row 4 of table C.2 (MT C)

3.667 = Carbon to carbon dioxide conversion factor

- (5) Determine the appropriate value to use for the average carbon that would have been stored in wood products in landfills over 100 years (WP_{landfill,y}) based on the following and using equation C.8:
 - (A) Landfill carbon storage is excluded from calculations of wood-product carbon in years when actual harvesting volumes of standing live and standing dead trees exceed estimated baseline harvesting volumes, assessed cumulatively since project start; and
 - (B) Landfill carbon storage is included in calculations of wood-product carbon in years when actual harvesting volumes are below estimated baseline harvesting volumes, assessed cumulatively since project start.

Equation C.10. Actual Carbon Delivered to Mill Using Wood Volume

 $AC_{dm,i,y} = \frac{HW_{vol,i,y} \ x \ WDF_i \ x \ 0.5}{2,204.6}$

Where.

 $AC_{dm,i,y}$ = Actual carbon in standing live trees harvested and delivered to a mill during the reporting period; calculated separately for each species (MT C)

i = Species harvested in reporting period

v = Reporting period

 $HW_{vol.i.v}$ = Volume of wood, of species i, harvested during the reporting period (ft³)

 WDF_i = Wood density factor for species i. Obtain wood density factor from Smith et al. if project is located in the Pacific Northwest and from the USFS Wood Handbook if project is located in other regions.

0.5 = lbs. C/lb. wood

Equation C.11. Actual Carbon Delivered to Mill Using Green Weight of Wood

 $BC_{dm,i,y} = \frac{(HW_{gw,i,y} - WW_i) \times 0.5}{2,204.6}$

= lbs. C/MT C

Where.

2,204.6

= Actual carbon in standing live trees harvested and delivered to a mill during the $BC_{dm,i,v}$

reporting period; calculated separately for each species (MT C)

Species harvested in reporting period

 Reporting period У

 $HW_{gw,i,y}$ = Green weight of wood, of species i, harvested during the reporting period (lb.)

 WW_{i} Water weight of wood based on moisture content of the wood, of species i,

harvested during the reporting period (lb.)

0.5 = lbs. C/lb. wood

2.204.6 = lbs. C/MT C

> (2)Determine the total amount of carbon in harvested standing live trees delivered to mills transferred into wood products during the reporting period (CTWP_{i,v}) using equation C.12;

Equation C.12. Actual Carbon Transferred to Wood Products

 $CTWP_{i,v} = AC_{dm,i,v} \times ME_i$

Where.

= Carbon in harvested standing live trees transferred to wood products during the $CTWP_{i,v}$

reporting period; calculated separately for each species (MT C)

Species harvested in reporting period

= Reporting period У

 $AC_{dm,i,y}$ = Actual carbon in standing live trees harvested and delivered to a mill during the

reporting period; calculated separately for each species (MT C)

 ME_{i}

= Mill efficiency for species i; use the actual efficiency from the mill, if available, or the mill efficiency identified for the project's mill location(s) obtained from the Regional Mill Efficiency Database found on the Forest Offset Protocol

Resources section of ARB's website; if the mill efficiency is not available at the

species level, an aggregate mill efficiency may be used (%)

= lbs. C/lb. wood 0.5

2.204.6 = lbs. C/MT C

- (3) Determine the average amount of carbon transferred to wood products that will remain stored in in-use wood products over 100 years (WP_{in-use,y}) by completing the following steps:
 - (A) Determine the percentage of a harvest that ends up in each wood product class during the reporting period, determined separately for each species if data is broken down by species (PC_{i,v}), by:
 - Obtaining a verified report from the mill(s) where the project area's logs are sold indicating the product class categories the mill(s) sold that year;
 - If a verified report cannot be obtained, looking up default wood product classes for the project's assessment area, as given in the Assessment Area Data File associated with this protocol version available in the Forest Offset Protocol Resources section of ARB's website; or
 - If breakdowns for wood product classes are not available from either of these sources, classify all wood products as "miscellaneous;"
 - (B) Enter the percentages into row 1 of table C.3 (PC_{i,y}). Complete a separate table for each species harvested during the reporting period;
 - (C) Determine the amount of carbon transferred to each product class, determined separately for each species if wood product classes are broken down by species (CTPC_{i,v}), using equation C.13;

Equation C.13. Actual Carbon Transferred to In-Use Wood Products by Product Class $CTPC_{i,v} = CTWP_{i,v} \times PC_{i,v}$ Where. $CTPC_{i,v}$ = Carbon transferred to each product class; calculated separately for each species if wood product classes are broken down by species (MT C) Species harvested during the reporting period = Reporting period $CTWP_{i,v}$ = Carbon in harvested standing live trees transferred to wood products during the reporting period; calculated separately for each species (MT C) $PC_{i,y}$ = Percentage of harvest that ends up in each product class during the reporting period; determined separately for each species if data is broken down by species (%)

(D) Enter the amount of carbon transferred to each product class (CTPC_{i,y}) into row 2 of table C.3. Complete a separate table for each species harvested during the reporting period;

Table C.3. Worksheet to Estimate Actual Long-Term Carbon Storage in In-Use Wood Products

Rows		Α	В	С	D	Е	F	G
	Wood Product Class	Softwood Lumber	Hardwood lumber	Softwood Plywood	Oriented Strandboard	Non Structural Panels	Miscellaneous Products	Paper
1	% in each class	(X%)	(X%)	(X%)	(X%)	(X%)	(X%)	(X%)
2	Metric tons C in each class	(2A)	(2B)	(2C)	(2D)	(2E)	(2F)	(2G)
3	100-year average storage factor (in-use)	0.463	0.250	0.484	0.582	0.380	0.176	0.058
4	Average C stored in in-use wood products (metric tons)	(4A)	(4B)	(4C)	(4D)	(4E)	(4F)	(4G)

- (E) Multiply the values in 2A through 2G by the 100 year average storage factor provided in 3A through 3G and enter the resulting values in row 4 of table C.3; and
- (F) Calculate the average carbon, in terms of CO₂e, stored in in-use wood products over 100 years (WP_{in-use,v}) using equation C.14.

Equation C.14. Average Actual Carbon Stored in In-Use Wood Products Over 100 Years

 $WP_{in\text{-use},y} = \sum (Row 4) \times 3.667$

Where,

 $WP_{in\text{-use},y}$ = Average carbon stored in in-use wood products over 100 years during the

reporting period (MT CO₂e)

y = Reporting period

Row 4 = Values contained within row 4 of table C.3 (MT C)

3.667 = Carbon to carbon dioxide conversion factor

- (4) Determine the average amount of carbon transferred to wood products that will remain stored in wood products in landfills over 100 years (WP_{landfill,y}) by completing the following steps:
 - (A) Determine the percentage of a harvest that ends up in each wood product class during the reporting period, determined separately for each species if data is broken down by species (PC_{i,v}), by:
 - Obtaining a verified report from the mill(s) where the project area's logs are sold indicating the product class categories the mill(s) sold that year;
 - If a verified report cannot be obtained, looking up default wood product classes for the project's assessment area, as given in the Assessment Area Data File associated with this protocol version available in the Forest Offset Protocol Resources section of ARB's website: or
 - If breakdowns for wood product classes are not available from either of these sources, classify all wood products as "miscellaneous:"
 - (B) Enter the percentages into row 1 of table C.4 (PC_{i,y}). Complete a separate table for each species harvested during the reporting period;
 - (C) Determine the amount of carbon transferred to each product class, determined separately for each species if wood product classes are broken down by species (CTPC_{i,v}), using equation C.15;

Equation C.15. Actual Carbon Transferred to Wood Products in Landfills by Product Class

 $CTPC_{i,v} = CTWP_{i,v} \times PC_{i,v}$

Where,

 $PC_{i,y}$

*CTPC*_{i,y} = Carbon transferred to each product class; calculated separately for each species if wood product classes are broken down by species (MT C)

i = Species harvested during the reporting period

y = Reporting period

*CTWP*_{i,y} = Carbon in harvested standing live trees transferred to wood products during the reporting period; calculated separately for each species (MT C)

 Percentage of harvest that ends up in each product class during the reporting period; determined separately for each species if data is broken down by species (%) (D) Enter the amount of carbon transferred to each product class (CTPC_{i,y}) into row 2 of table C.4. Complete a separate table for each species harvested during the reporting period;

Table C.4. Worksheet to Estimate Actual Long-Term Carbon Storage in Wood Products in Landfills

Rows		Α	В	С	D	Е	F	G
	Wood Product Class	Softwood Lumber	Hardwood lumber	Softwood Plywood	Oriented Strandboard	Non Structural Panels	Miscellaneous Products	Paper
1	% in each class	(X%)	(X%)	(X%)	(X%)	(X%)	(X%)	(X%)
2	Metric tons C in each class	(2A)	(2B)	(2C)	(2D)	(2E)	(2F)	(2G)
3	100-year average storage factor (landfills)	0.298	0.414	0.287	0.233	0.344	0.454	0.178
4	Average C stored in landfills (metric tons)	(4A)	(4B)	(4C)	(4D)	(4E)	(4F)	(4G)

- (E) Multiply the values in 2A through 2G by the 100 year average storage factor provided in 3A through 3G and enter the resulting values in row 4 of table C.4; and
- (F) Calculate the average carbon, in terms of CO₂e, stored in wood products in landfills over 100 years (WP_{landfill,y}) using equation C.16.

Equation C.16. Average Actual Carbon Stored in Wood Products in Landfills Over 100 Years

 $WP_{landfill,y} = \sum (Row 4) \times 3.667$

Where,

 $WP_{landfill,y}$ = Average carbon stored in wood products in landfills over 100 years during the

reporting period (MT CO₂e)

y = Reporting period

Row 4 = Values contained within row 4 of table C.4 (MT C)

3.667 = Carbon to carbon dioxide conversion factor

- (5) Determine the appropriate value to use for the average carbon stored in wood products in landfills over 100 years (WP_{landfill,y}) based on the following and using equation C.17:
 - (A) Landfill carbon storage is *excluded* from calculations of wood-product carbon in years when actual harvesting volumes of standing live and standing dead trees exceed estimated baseline harvesting volumes, assessed cumulatively since project start; and
 - (B) Landfill carbon storage is included in calculations of wood-product carbon in years when actual harvesting volumes of standing live and standing dead trees are below estimated baseline harvesting volumes, assessed cumulatively since project start; and

Equation C.17. Average Actual Carbon Stored in Wood Products in Landfills Over 100 Years for Use in Equation C.18

If
$$\sum_{n=1}^{y} (AC_{hv,n} - BC_{hv,n}) < 0$$
, then $WP_{landfill,y} = \sum (Row 4) \times 3.664$

If
$$\sum_{n=1}^{y} (AC_{hv,n} - BC_{hv,n}) > 0$$
, then $WP_{landfill,y} = 0$

Where,

WP_{landfill,y} = Average carbon stored in wood products in landfills over 100 years from wood harvested during the reporting period

 AC_{hvn} = Actual amount of carbon in standing live trees (whole tree including belowground biomass and bark) harvested in reporting period n (MT CO_2e)

BC_{hv,n} = Estimated average amount of carbon in standing live and standing dead trees (whole tree including belowground biomass and bark) that would have been harvested in reporting period n (MT CO₂e)

y = Reporting period

Row 4 = Values contained within row 4 of table C.4; sum values for all species (MT C)

(6) Determine the actual carbon in wood products produced during the reporting period that is projected to remain stored for at least 100 years (AC_{wp,y} to be used in equation 5.1) using equation C.18.

Equation C.18. Total Carbon Stored in Wood Products

$$AC_{wp, y} = \sum_{i} WP_{in-use, y} + \sum_{i} WP_{landfill, y}$$

Where,

 $AC_{wp,y}$ = Actual carbon in wood products produced during the reporting period that is projected to remain stored for at least 100 years (MT CO₂e)

 $WP_{in\text{-}use,y}$ = Average carbon stored in in-use wood products over 100 years from wood harvested during the reporting period (MT CO_2e)

WP_{landfill y} = Average carbon stored in wood products in landfills over 100 years from wood harvested during the reporting period (MT CO₂e)

i = Species harvested in reporting period

y = Reporting period

Appendix D. Determination of a Forest Project's Reversal Risk Rating

ARB maintains a Forest Buffer Account to insure against unintentional reversals. ARB offset credits will be contributed to the Forest Buffer Account pursuant to the Regulation. The quantity of the contribution is determined by a project's reversal risk rating based on the potential for reversals associated with different types of risks and project-specific circumstances.

- (a) The Offset Project Operator or Authorized Project Designee is required to determine the project's reversal risk rating prior to listing, and recalculate it every time the forest project undergoes verification.
- (b) If estimated risk values and associated mitigation measures are updated as improvements in quantifying risks or changes in risks are determined, any adjustments to the reversal risk ratings will affect only current and future year contributions to the Forest Buffer Account.
- (c) For a Qualified Conservation Easement to be considered for a reporting period it must be in place prior to the end of the reporting period.
- (d) Risks that may lead to reversals are classified into the categories identified in table D.1.

Table D.1. Forest Project Risk Types

Risk Category	Risk Type	Description
Financial	Financial Failure Leading to Bankruptcy	Financial failure can lead to bankruptcy and/or alternative management decisions to generate income that result in reversals through over-harvesting or conversion
	Illegal Harvesting	Loss of project stocks due to timber theft
Management	Conversion to Non- Forest Uses	Alternative land uses are exercised at project carbon expense
	Over-Harvesting	Exercising timber value at expense of project carbon
Social	Social Risks	Changing government policies, regulations, and general economic conditions
	Wildfire	Loss of project carbon through wildfire
Natural Disturbance	Disease/Insects	Loss of project carbon through disease and/or insects
	Other Episodic Catastrophic Events	Loss of project carbon from wind, snow and ice, or flooding events

- (e) The project reversal risk rating must be determined using the tables in this appendix which are designed to identify and quantify the specific types of risks that may lead to a reversal, based on project-specific factors. The Offset Project Operator or Authorized Project Designee must determine the contribution to the reversal risk rating for each risk type below.
 - (1) Financial Risk: Financial failure of an organization resulting in bankruptcy can lead to dissolution of agreements and forest management activities to recover losses that result in reversals. Forest projects that employ a qualified conservation easement or that occur on public or tribal lands have lower risk.

Table D.2. Financial Risk

Project Specific Circumstances	Contribution to Reversal Risk Rating
Forest project with a qualified conservation easement	1%
Forest project on public or tribal lands	1%
Forest project without a qualified conservation easement and not on public or tribal lands	5%

- (2) Management Risk: Management failure is the risk of management activities that directly or indirectly could lead to a reversal
 - (A) Management Risk I Illegal Removals of Forest Biomass: Illegal logging occurs when biomass is removed either by trespass or outside of a planned set of management activities that are controlled by regulation. Illegal logging is exacerbated by lack of controls and enforcement activities.

Table D.3. Risk of Illegal Removals of Forest Biomass

Project Specific Circumstances	Contribution to Reversal Risk Rating
Forest project within the United States	0%

(B) Management Risk II – Conversion of Project Area to Alternative Land
Uses: High values for development of housing and/or agriculture may
compete with timber and carbon values and lead to a change in land use
that affects carbon stocks. The risk of conversion of any project area to

other non-forest uses is related to the probability of alternative uses, which are affected by many variables, including population growth, topography, proximity to provisions and metropolitan areas, availability of water and power, and quality of access to the project area.

Table D.4. Risk of Conversion to Alternative Land Use

Project Specific Circumstances	Contribution to Reversal Risk Rating
Forest project with a qualified conservation easement that explicitly encumbers all development rights	0%
Forest project on public or tribal lands	0%
Forest project without a qualified conservation easement that explicitly encumbers all development rights and not on public or tribal lands	2%

(C) Management Risk III – Over-Harvesting: Favorable timber values, among other reasons, may motivate an Offset Project Operator or Authorized Project Designee to realize timber values at the expense of managing carbon stocks for which ARB or registry offset credits have been issued. Additionally, reversals can occur as the result of harvest associated with fuels treatments.

Table D.5. Risk of Over-Harvesting

Project Specific Circumstances	Contribution to Reversal Risk Rating
Forest project with a qualified conservation easement that explicitly encumbers all timber harvesting associated with project stocks	0%
Forest project on public or tribal lands	0%
Forest project without a qualified conservation easement that explicitly encumbers all timber harvesting associated with project stocks and not on public or tribal lands	2%

(3) Social Risk: Social risks exist due to changing government policies, regulations, and general economic conditions. The risks of social or political actions leading to reversals are low, but could be significant.

Table D.6. Social Risk

Project Specific Circumstances	Contribution to Reversal Risk Rating
Forest project within the United States	0%

- (4) Natural Disturbance Risk: Natural disturbances can pose a significant risk to the permanence of the GHG emission reductions and GHG removal enhancements. Natural disturbance risks are only partially controllable by management activities. Management activities that improve resiliency to wildfire, insects, and disease can reduce these risks. Management activities that shift harvesting practices from live sequestering trees to trees that have succumbed to natural disturbances reduce or negate the reversal depending on the size and location of the disturbance.
 - (A) Natural Disturbance Risk I Wildfire: A wildfire has the potential to cause significant reversals, especially in certain carbon pools. These risks can be reduced by certain techniques including reducing surface fuel loads, removing ladder fuels, adding fuel breaks, and reducing stand density. However, these techniques cannot reduce emission risk to zero because all landowners will not undertake fuel treatments, nor can they prevent wildfire from occurring.

Table D.7. Natural Disturbance Risk I – Wildfire

Project Specific Circumstances	Contribution to Reversal Risk Rating
Forest project that has conducted fire risk reduction work on the project area that contributed to lowering the fire risk for the entire project area as confirmed in the form of written communication from either the local or state fire protection agency who has direct responsibility for fire protection over the project area. The methodology for how the project-specific assessment being applied must be submitted as part of the OPDR.	2%
Forest project that has not conducted fire risk reduction work on the project area	4%

(B) Natural Disturbance Risk II - Disease or Insect Outbreak: A disease or insect outbreak has the potential to cause a reversal, especially in certain carbon pools.

Table D.8. Natural Disturbance Risk II – Disease or Insect Outbreak

Project Specific Circumstances	Contribution to Reversal Risk Rating
Forest project within the United States	3%

(C) Natural Disturbance Risk III - Other Episodic Catastrophic Events: A major wind-throw event (hurricane, tornado, high wind event) has the potential to cause a reversal, especially in certain carbon pools.

Table D.9. Natural Disturbance Risk III – Other Episodic Catastrophic Events

Project Specific Circumstances	Contribution to Reversal Risk Rating	
Forest project within the United States	3%	

(f) Use table D.10 to summarize the forest project's reversal risk rating. As indicated above, projects that employ a qualified conservation easement, or that occur on public lands, are exempt from certain risk categories. Such qualified conservation easements must clearly identify the goals and objectives of the forest project according to the terms of this protocol.

Table D.10. Project Contribution to the Buffer Account Based on Risk.

Risk Type	Risk Category	Contribution to Reversal Risk Rating From Tables D.3-D.9
Financial	Financial Failure	
Management	Illegal Forest Biomass Removal	
	Conversion	
	Over-Harvesting	
Social	Social	
	Wildfire	
Natural Disturbance	Disease or Insect Outbreak	
	Other Catastrophic Events	

(g) The forest project's reversal risk rating is calculated using equation D.1.

Appendix E. Reforestation Project Eligibility

Reforestation projects on lands that have undergone a significant disturbance must assess their eligibility using the standardized approach presented in this appendix to determine whether reforestation activities are likely to be "business as usual" based on the net present value for the timber expected to be produced from reforestation.

- (a) A reforestation project is considered "business as usual" if the net present value for expected timber is \$0 or more.
- (b) To determine whether a reforestation project is eligible, perform the following steps:
 - (1) Identify whether site preparation costs are high or low:
 - (A) Site preparation costs are high if:
 - Competing species management (including mechanical removal and/or use of herbicides) has been or will be conducted on 50 percent or more of the project area; or
 - Soil ripping has occurred or will occur on more than 50 percent of the project area.
 - (B) Site preparation costs are low for all other projects.
 - (2) Identify the value of harvested products (high, medium, low, or very low) corresponding to the project's assessment area from the Assessment Area Data File associated with this protocol version available from the Forest Offset Protocol Resources section of ARB's website.
 - (3) Identify the standard rotation length for the project's assessment area, from the Assessment Area Data File associated with this protocol version available from the Forest Offset Protocol Resources section of ARB's website.
 - (4) Identify the site class category for the project area. The category must be consistent with the stated site class provided at time of listing. Projects with mixed site classes must round to the nearest site class category based on a weighted average.
 - (A) Site classes I and II are classified as 'higher'.
 - (B) Site classes III, IV, and V are classified as 'lower'.

(5) Determine whether the forest project is eligible according to the identified site preparation costs, value of harvested products, rotation length, and site class, as indicated in table E.1.

Table E.1. Determination of Reforestation Project Eligibility

Site	Value of Harvested	Rotation Length	Site Class	Eligibility	Scenario #
Preparation Costs	Products				#
		Short, Medium, or Long	Higher	Not Eligible	1
	High	Short, Mediam, or Long	Lower	Not Eligible	2
	riigii	Extremely Long	Higher	Eligible	3
		Extremely Long	Lower	Eligible	4
	Medium	Short or Medium	Higher	Not Eligible	5 6
		Short of Medidiff	Lower	Not Eligible	
		Long	Higher	Not Eligible	7
High Site	Mediaiii	Long	Lower	Eligible	8
Preparation		Extremely Long	Higher	Eligible	9
		Extremely Long	Lower	Eligible	10
		Short	Higher	Not Eligible	11
	Low	Short	Lower	Eligible	12
	LOW	Medium, Long, or	Higher	Eligible	13
		Extremely Long	Lower	Eligible	14
	Very Low	Short, Medium, Long, or	Higher	Eligible	15
	very Low	Extremely Long	Lower	Eligible	16
		Short or Medium	Higher	Not Eligible	17
	High	Short of Medidiff	Lower	Not Eligible	18
	riigii	Long or	Higher	Not Eligible	19
		Extremely Long	Lower	Eligible	20
		Short or Medium	Higher	Not Eligible	21
Madium		Short of Mediani	Lower	Not Eligible	22
	Medium	Long	Higher	Not Eligible	23
	Mediaiii	Long	Lower	Eligible	24
	Low Site	Extremely Long	Higher	Eligible	25
Low Site		Extremely Long	Lower	Eligible	26
Preparation		Short	Higher	Not Eligible	27
		Short	Lower	Not Eligible	28
	Low	Modium	Higher	Not Eligible	29
		Medium	Lower	Eligible	30
		Long or Extremely Long	Higher	Eligible	31
		Long of Extremely Long	Lower	Eligible	32
	Very Low	Medium, Long, or	Higher	Eligible	33
	V GI Y LOW	Extremely Long	Lower	Eligible	34
		Short	Higher	Not Eligible	35
		Official	Lower	Not Eligible	36

Appendix F. Determining a Value for Common Practice – Quantification Methodology

Improved forest management projects on private lands must determine the common practice value for the project area from FIA data, based on its geographic location and boundaries. Offset Project Operators or Authorized Project Designees for improved forest management projects must perform the following steps to determine the appropriate common practice value:

- (a) Determine the geographic ecosection(s) or supersection(s) within which the project area is located by consulting the supersection maps available from the Forest Offset Protocol Resources section of ARB's website;
- (b) Determine which assessment area(s) are included within the project area, reference the Assessment Area Data File associated with this protocol version available from the Forest Offset Protocol Resources section of ARB's website and compare the tree species in the project area to the species list associated with each assessment area in the project's ecosection(s) or supersection(s) identified in the previous step;
- (c) Determine the acreage of the project area that falls within each assessment area contained in the ecosection(s) or supersection(s). Any contiguous area 20 acres or greater within the project area that consists of a separate vegetation community must be independently mapped;
- (d) For assessment areas where data are disaggregated by high and low site classes in the Assessment Area Data File associated with this protocol version available from the Forest Offset Protocol Resources section of ARB's website, the Offset Project Operator or Authorized Project Designee must further stratify the project area and identify the acreage that falls within each site class;
 - A "high" site class means the average of site class productivity codes I-IV
 (basal area growth of ≥85 cubic feet/acre/year).
 - (2) A "low" site class means the average of site class productivity codes V-VII (basal area growth of <85 cubic feet/acre/year).

- (e) Determine the portion of the project area that is in each site class for each assessment area using soils data from a state or federal agency, direct site class data from a state or federal agency, attestation from a state forester, or through field analysis. The Offset Project Operator or Authorized Project Designee must demonstrate that it has identified and assigned site trees for each strata or forest type grouping based upon the methodology described in the FIA Database National Core Field Guide Version 6 (October 2012), Section 7 to determine high or low site class for its project area. Whatever method is used, documentation of the analysis must be provided to the verifier at the project's initial verification;
- (f) If data for an assessment area are provided for both high and low site classes, and an Offset Project Operator or Authorized Project Designee is unable or unwilling to stratify the project area into site classes using an acceptable method described above, then the high site-class common practice statistic must be used for all acres within the assessment area;
- (g) For each assessment area and site class stratum within the project area, identify the appropriate common practice statistic from the assessment area data file associated with this protocol version available from the Forest Offset Protocol Resources section of ARB's website. The value displayed in the Assessment Area Data File associated with this protocol version indicates CO₂e metric tons per acre in the above ground portion (bole, bark, top and branches) of live trees; and
- (h) Determine a single common practice value for the entire project area by calculating the average of the common practice statistics for each assessment area and site class, weighted by the number of acres of each assessment area and site class within the project area.

Appendix G. References

Brown, S., D. Shoch, T. Pearson, and M. Delaney. 2004. *Methods for Measuring and Monitoring Forestry Carbon Projects in California*. Winrock International, for the California Energy Commission, PIER Energy-Related Environmental Research. 500-04-072F.

Cairns M.A., S. Brown, E.H. Helmer, and G.A. Baumgardner. 1997. Root biomass allocation in the world's upland forest. Oecologia, 111, 1-11.

Domke et al. 2011. Accounting for density reduction and structural loss in standing dead trees: Implications for forest biomass and carbon stock estimates in the United States. Carbon Balance and Management 2011 6:14. Available: http://www.arb.ca.gov/cc/capandtrade/offsets/copupdatereferences/domke_2011.pdf

Harmon, Mark E.; Woodall, Christopher W.; Fasth, Becky; Sexton, Jay; Yatkov, Misha. 2011. Differences between standing and downed dead tree wood density reduction factors: A comparison across decay classes and tree species. Res. Pap. NRS-15. Newtown Square, PA: U.S. Department of Agriculture, Forest Service, Northern Research Station. 40 p.

Miles, Patrick D; Smith, W. Brad. 2009. Specific gravity and other properties of wood and bark for 156 tree species found in North America. Res. Note NRS-38. Newtown Square, PA: U.S. Department of Agriculture, Forest Service, Northern Research Station. 35 p.

Smith, James E.; Heath, Linda S.; Skog, Kenneth E.; Birdsey, Richard A. 2006. Methods for calculating forest ecosystem and harvested carbon with standard estimates for forest types of the United States. Gen. Tech. Rep. NE-343. Newtown Square, PA: U.S. Department of Agriculture, Forest Service, Northeastern Research Station. 216 p.

Technical Guidelines, Voluntary Reporting of Greenhouse Gases (1605(b)) Program. January 2007. Office of Policy and International Affairs. United States Department of Energy.

Woodall, Christopher W.; Heath, Linda S.; Domke, Grant M.; Nichols, Michael C. 2011. Methods and equations for estimating aboveground volume, biomass, and carbon for trees in the U.S. forest inventory, 2010. Gen. Tech. Rep. NRS-88. Newtown Square, PA: U.S. Department of Agriculture, Forest Service, Northern Research Station. 30 p and appendices.